

DEPARTMENT OF ARCHIVES AND HIS ATLANTA, GEORGIA: PHONE: 322-001 AREA CODE 404



Anderson, John L. Papers

REEL NO. 2894 B Positive 188-62

Deeds, sale notices, plats, mortgages, receipts and miscellaneous legal papers (1852-1936) relating to the Anderson family of Wilkes County, Ga. Most of the property referred to in the papers is located in or near Danburg, a small town in Wilkes County. Also included are legal papers relating to other Wilkes County families.

Collection is arranged alphabetically by name of individual to whom the

An inventory precedes the collection on film.

95 items

In possession of: Mrs. Evie Chancey 2011 Connally Drive

East Point, Georgia

REDUCTION: EXPOSURE:

Date microfilmed: APR 181968

JOHN L. ANDERSON Collection and Anderson Family - Wilkes County, Ga.

In Possession of: Mrs. Evie Chancey

2011 Connally Drive East Point, Georgia

# ANDERSON ENWARD R. (Estate)

Legal Notice of Sale of Property of E.R. Anderson by John L. Anderson and George W. Anderson, administrators. -and- Indenture dated 12/1/1857, between John L. Anderson and George W. Anderson, administrators of E.R. Anderson; and Felix Thurmond of Wilkes County, Ga. to 366 acres known as the "mill tract" \* with mill included. Recorded Superior Court Clerk's Office, Book 56, Page 82, Wilkes County, Ga.

\*"Anderson's Mill on Fishing Creek in the eastern part of Wilkes County was the location described in a Revolutionary story." SEE: The Story of Wilkes County by E. A. Bowen, p. 19.

- Legal Notice of Sale of property of E.R. Anderson by John L. Anderson and George W. Anderson, Administrators, and Indenture dated 12/1/1857, between above mentioned Administrators and Felix Thurmond to 80 acres known as the "Danforth Land". Recorded Superior Court Clerk's Office, Book 56, page 82. Daniel H. Standard, Wm. Q. Anderson and John A. Truslow, J. P., Witnesses.
- 3. Legal Notice of Sale of property of E.R. Anderson by John L. Anderson and George W. Anderson, Administrators; and Indenture dated 12/1/1857, between above mentioned administrators and Felix Thurmond to store house and land in Danbury. Recorded Superior Court Clerk's Office, Book 56, page 87, Wilkes County, Ga. Witnesses Daniel H. Standard, Wm. Q. Anderson and John A. Truslow, J.P.
- 4. Legal Notice of Sale of property of E.R. Anderson by John L. Anderson and George W. Anderson, Administrators; and Indenture between above mentioned administrators and Felix Thurmond to 5 acres known as "Tanyard". Recorded Superior Court Clerk's Office, Book 56, page 85, Wilkes County, Ga. Witnesses: Daniel H. Standard, Wm. Q. Anderson and John A. Truslow, J.P.
- Legal Notice of Sale of property of E.R. Anderson by John L. Anderson Administrator; and A.S. Anderson, Wilkes County, Ga. to 9½ acres of land known as the "Sand Town Lot", a portion of dower of Mrs. J.F.
   Anderson (deceased). Recorded Superior Court Clerk's Office, Book 13, page 291, Wilkes County, Ga.

- 6. Legal notice of Sale of property of E.R. Anderson by John L. Anderson Administrator; and Indenture dated 1/1/1878, between John L. Anderson Administrator of Edmond R. Anderson estate and A.S. Anderson, to 190 acres, known as the "homeplace" portion of dower of Mrs. J.F. Anderson. Recorded Superior Court Clerk's Office, Book 13, page 390, Wilkes County Ga. Witnesses, W.N. Powell and W.P. Bradford, N.P.
- 7. Indenture dated 2/9/1878, Wilkes County, Ga. between A.S. Anderson, Wilkes County, Ga. and John L. Anderson, to % acres known as the "Sand Town Twact" portion of dower of Mrs. J.F. Anderson (deceased). Plat and description attached. Recorded Superior Court Clerk's Office, Book 13, page 298. Witnesses, W. N. Powell and W.P. Bradford, N.P. Wilkes County, Ga.

#### ANDERSON, EARLE R.

- 8. Indenture dated 7/18/1902, Wilkes County, Ga. between E.R. Anderson, Wilkes County, Ga. and Mrs. Mark Cooper Pope, Wilkes County, Ga. to 380 acres formerly conveyed to John L. Anderson by Felix Ghurmond. Also 295% acres occupied by Powell and 2 acres conveyed to John L. Anderson by J.H. & L.E. Walton. Said tracts having been conveyed to E.R. Anderson by F.H. Anderson, F.L. Anderson, E.E. Anderson and P.H.Anderson. Recorded Superior Court Clerk's Office, Book 40, pages 490-91, Wilkes County, Ga. Witnesses W.S. Lane and W.A. Slaton, N.P.
- Bond for Title, dated 12/18/1909, Wilkes County, Ga. from E.R. Anderson to Pink and Fannie Lou Anderson. Witnesses: F.H. Colley, and Geo. Bose, N.P. (Not recorded)
- 10. Indenture dated 3/8/1913, Wilkes County, Ga. between Earle R. Anderson of Wilkes County, Ga. and Misses Pink H. & F.L. Anderson, both of Wilkes County, Ga. to 1.04 acres in village of Danburg. Recorded Superior Court Clerk's office, book A-47, page 273. Witnesses: Ada Langford and J.E. Calloway, Clk. Wilkes County, Ga.
- Fi-Fa dated 6/3/1914, Wilkes County, Ga. against E.R. Anderson, maker of note and F.H. Anderson and Mark Cooper Pope endorsers. Signed by D.C.C. Binns, Clerk.
- 12. Indenture dated 1/15/1915, Wilkes County, Ga. between E.R. Anderson, Wilkes County, Ga. and Pink H. Anderson, both of Wilkes County, Ga. to 1/5 undivided interest in the lot in Danburg village; tract of land known as Anderson's Mill; and tract of land known as Heard Mill place. Witnesses J.E Calloway, S.C.C., and J.T. Irwin, Jr. Mayor of City of Washington. Recorded Superior Court Clerk's office, Book A-48, page 102.

# ANDERSON, MRS. FANNIE H. (Wife of John L. Anderson)

13. Certified copy of decision or choice of Mrs. Fannie H. Anderson, widow of John L. Anderson to take a child's part of the real estate of her late husband in lieu of dower. Signed F.H. Anderson and witnessed by E.D. Beard, J.P. --and-- Order by Ordinary that this decision or choice

# Anderson, Mrs. Fannie H. continued -

by Mrs. Anderson be placed on the records. Dated 2/17/1890, and signed by E. M. Anthony, Ordinary. Copy dated 7/5/1894 and signed by J.W. Binns, Ordinary. Recorded Ordinary's Minute Book 3, page 216.

- Indenture dated 2/22/1892, Wilkes County, Ga. between Fannie H. Anderson 14. one of the heirs of John L. Anderson; and S. Phinizy, J. Phinizy, J. Phinizy and J. Tobin (all of Richmond County, Ga. merchants doing business in Augusta). The firm of J.T. Heard & Co. of Danburg, Wilkes County, Ga. which was composed of J.T. Heard and Fannie H. Anderson, being indebted to Phinizy and Co. as witnessed by two promissory notes. This indenture made for the purpose of securing payment of said notes. Mrs. Anderson was conveying her 1/5 interest to lands held by John L. Anderson, deceased, as follows: That tract known as the Gartrell place (350 acres), Thurmond field (100 acres), Griffin place (200 acres), the Heard place (900 acres), the Lane Place (500 acres), the Bentley Place (300 acres), the Thurmond Place (300 acres), the Anderson Place (200 acres). Indenture made with understanding that should the indebtedness due Phinizy & Co. be paid off by heirs of John L. Anderson, then this Indenture would be void. Signed by F.H. Anderson, witnesses: J.E. Heard and S.K. Wynn, N.P. Recorded Superior Court Clerk's office, Book 22, page 172, Wilkes County,
- 15. Indenture dated 12/11/1893, Wilkes County, Ga. between Caladania Turner and Sarah Turner to Jesse T. Heard and F.H. Anderson to 30 acrestract on the Delhi Road being ½ or 3/4 mile from Delhi. Also two bay mare mules, buggy, harness, wagon & harness and one cow. Signed by Caladonia (x mark) Turner and Sally (x mark) Turner. Witnesses W.N. Bund and S.K. Wynn, N.P. Recorded Superior Court Clerk's office, Book 12, page 302, Wilkes County, Ga.
- 16. Plat of 200 acres being the property of Mrs. Fannie H. Anderson, dated 7/25/1896, known as "Griffin Place".
- Notice from Washington Loan and Banking Company dated 6/22/1896, regarding draft they were holding. Boyce Ficklin, Cashier.
- 18. Receipt from Southern Mutual Insurance Company dated 9/6/1906, signed by Billups Phinizy, President and A.E. Griffith, Secretary for premium paid by Mrs. F.H. Anderson. -and- Letter dated 9/30/1906, Washington, Ga. to Mrs. F.H. Anderson from S.H. Hardeman, concerning receipt.
- Quit Claim deed dated 10/4/1906, Wilkes County, Ga. between E.R., F.L., P.H., and Estell Anderson; and Mrs. F.H. Anderson. Signed by E.R.Anderson, F.L. Anderson, P.H. Anderson and Estelle Anderson. Witnesses - J.N.Wolf and W.T. Standard, N.P. Recorded Superior Court Clerk's Office, Book A44, page 473.
- 20. Indenture dated 3/30/1926, Wilkes County, Ga. by Miss Pink H. Anderson and Miss Fannie Lewis Anderson, Executrices of the Last Will and Testament of Mrs. F.H. Anderson; to Miss Pink H. Anderson to 175 acres being half of the Felix Thurmond place. Signed by Fannie lew Anderson and Pink H. Anderson. Witnesses M.M. Blackmon and Thos. H. Anderson, J.P. Recorded Superior Court Clerk's Office, Book A56, page 594, Wilkes County, Ga.

Jöhn L. Anderson Page - 4

Postal card to Mrs. F.H. Anderson, Danburg, Ga. from LeBoutillier Bros.
 23rd St., New York, advising her order had been received.

#### ANDERSON, JOHN L.

- 22. Indenture dated 12/18/1852, Wilkes County, Ga. between Moses J. McLendon, Wilkes County, Ga. and John L. Anderson to lot of land in Danburg, containing ½ acre and grocery store. Witnesses Felix Thurmond and John A. Truslow, J.P. Recorded Superior Court Clerk's office, Book RRR, page 94.
- Bill of Sale of Slave dated 2/10/1855, from William M. Jones to John L. Anderson. Witnesses - Wm. Q. Anderson and Daniel H. Standard.
- 24. Sales agreement entered into by W.D. Quinn and John L. Anderson for Quinn's interest in Store house of Barksdale and Co. in Danburg, dated 12/3/1855. Signed by W.D. Quinn. Witnesses G.S. Smith and R. Walton. Recorded Superior Court Clerk's office, Book 56, page 60.
- 25. Indenture dated 12/5/1857, Wilkes County, Ga. between Felix Thurmond and John L. Anderson, to part of the "Danforth Tract", 80 acres. Signed by Felix Thurmond, witnesses Daniel H. Standard, Wm. Q. Anderson and John A. Truslow, J.P. Recorded Superior Court Clerk's office, Book 56, page 78.
- 26. Indenture dated 12/5/1857, Wilkes County, Ga. between Felix Thurmond and John L. Anderson to that tract of land in village of Danburg situated thereon the "storehouse". Signed by Felix Thurmond and witnesses Daniel H. Standard, Wm. Q. Anderson and John H. Truslow, J.P. Recorded Superior Court Clerk's Office, Book 56, page 78, Wilkes County, Ga.
- 27. Indenture dated 3/4/1859, between Sheriff Isaac A. McLendon, Wilkes County (as prescribed by law following sale arising from judgment of Fi Fa against John A. Trus1ow); and John L. Anderson to Truslow's house and lot in Danburg. Signed by Isaac A. McLendon, Sheriff. Witnesses R.T.Walton, and E.W. Anderson, J.P. Recorded Superior Court Clerk's office, Book 56, page 439.
- 28. Indenture dated 8/26/1863, Wilkes County, Ga. between Felix Thurmond and John L. Anderson to 330 acres on waters of Newford Creek. Signed by Felix Thurmond. Witnesses G.W. Muse and W.T. Anderson and John H. Walton, J.P. Recorded Superior Court Clerk's office, Book 56, page 438, Wilkes County, Ga.
- 29. Indenture dated 9/11/1863, Wilkes County, Ga. between John H. Walton and John L. Anderson to 39 acres in Danburg. Signed by John H. Walton; witnesses John M. Booker, Dudley Jones, J.P. Recorded Superior Court Clerk's office Book 56, page 438.
- 30. Letter dated 10/28/1865, Wilkes County, Ga. between John H. Walton and John L. Anderson to % acre of land in Danburg village containing dwelling house, meat house, stables and corn house. Signed by John H. Walton, witnesses: John M. Booker and E.W. Anderson, J.P. Recorded Superior Court Clerk's office, Book 56, page 440, Wilkes County, Ga.

- 31. Indenture dated 12/1/1866, Wilkes County, Ga. between Mrs. C.A. Stribling, of Wilkes County, and John L. Anderson to 12 acres in Danburg village. Signed by C.A. Stribling, witnesses G.W.Muse and J.H. Walton, J.P. Recorded Superior Court Clerk's office, Book 57, page 527.
- 32. Indenture dated 1/10/1868, Wilkes County, Ga. between Mark L. Heard of Wilkes County, Ga. and John L. Anderson to 200 acres known as the "Griffin Tract". Signed by Mark S. Heard and witnesses by: J.T.Adams, G.W. Muse and E.W. Anderson, J.P. Recorded Superior Court Clerk's office, Book 57, page 529.
- 33. Indenture dated 1/10/1868, Wilkes County, Ga. between Mark L. Heard of Wilkes County, Ga. and John L. Anderson to 985 acres known as the "Anderson Tract". Signed by Mark.L. Heard, witnessed by: J.T. Adams, G.W. Muse and E.W. Anderson, J.P. Recorded Superior Court Clerk's office, Book 57, page 530.
- 34. Indenture dated 1/18/1868, Wilkes County, Ga. between Mark L. Heard and John L. Anderson to 516 acres known as the "Lane Tract". Signed by Mark L. Heard and witnesses J.T. Adams, G.W. Muse and E.W. Anderson, J.P. Recorded Superior Court Clerk's Office, Book 57, page 531.
- 35. Accounting of Mr. Jno. L. Anderson, bought from J.J. Robertson and Company, for rope. Dated 5/25/1868.
- 36. Indenture dated 5/18/1869, Wilkes County, Ga. between Wm. L.Anderson and John L. Anderson to property in Danburg village conveyed 9/14/1863 to John H. Walton. Signed by W.L. Anderson and witnessed by W.A.Quinn, Jas. W. Bellow and Geo. Dyson, Clerk. Recorded Superior Court Clerk's office, Book 57, page 532.
- 37. Indenture dated 11/2/1869, Wilkes County, Ga. from James M. Dyson, Sheriff to John L. Anderson to property levied on by Nicholas Taliaferro. Signed by James M. Dyson, Sheriff. Said tract being the same set aside to Mrs. Phebe Stinson as a homestead, containing 50 acres more or less. Signed by J.M. Dyson, Sheriff. Witnesses Simpson Booker and Geo. Dyson, Ordinary. Recorded Superior Courts Clerk's office, Book 57, page 533.
- 38. Deed of Conveyance dated 6/27/1870, Wilkes County, Ga. between Geo. W. Anderson and John L. Anderson, both of Wilkes County, Ga. to tract of land known as the Bentley place containing 360 acres. Signed by Geo.W. Anderson and witnessed by Mark L. Heard and John H. Walters, J.P. Recorded Superior Court Clerk's office, Book 57, page 534.
- 39. Indenture dated 11/14/1871, Wilkes County, Ga. between John H. Walton and Mrs. Louisa E. Walton, Wilkes County, Ga. and John L. Anderson of Wilkes County, Ga. to that tract known as the Gartrell Tract, containing 427 acres. Signed by J.H. Walton Agent, and L.E. Walton. Witnesses: W.A. Quinn, M.L. Heard and E.W. Anderson, J.P. Recorded Superior Court 'Clerk's office, Book 57, page 535.

4

- 40. Indenture dated 9/5/1874, Wilkes County, Ga. between John L. Anderson and John D. Heard of Wilkes County, Ga. to that tract in village of Danburg, containing 16 acres. Signed by John L. Anderson and witnessed by W.N. Powell, Z.W. Anderson and J.N. Walton, J.P. (Not recorded)
- 41. Indenture dated 1/1/1876, Wilkes County, Ga. between Z.W. Anderson and John L. Anderson of the same County, to 10 acres. Signed by Z.W. Anderson. Witnessed by Geo. W. Anderson and W.P. Bradford, N.P. (Not recorded)
- 42. Quit Claim deed dated 11/15/1877, Wilkes County, Ga. between Bank of Washington, Wilkes County, Ga. end John L. Anderson to 10 acres adjoining lands of Mrs. E.J. Walton, widow of Charles T. Watson and being the same property conveyed by W.M. Jones to John A. Heard. Signed by D.M. DuBose, President, Bank of Washington, and A.W. Hire, Cashier. Witnesses M.P. Reese and G.W. Terry and Geo. Dyson, C.S.C. Recorded Superior Court Clerk's office, Book 13, page 289.
- 43. Receipt signed by Eliza E. Truslow to John L. Anderson in full consideration for a tract of land containing 3/4 of an acre. Signed by Eliza E. Truslow and witnesses G.B. Bench and C.J. Quinn. (Not recorded)

### ANDERSON, PINK H. (MISS)

- 44. Quit Claim deed dated 10/4/1906, Wilkes County, Ga. between F.H. Anderson F.L., E.R., and Estelle Anderson; and P.H. Anderson to that tract of land created in the division of the J.L. Anderson estate. Signed by F.H., F.L., E.R. and Estelle Anderson and witnessed by J.N. Wolf and W.T. Sturdard, N.P. Recorded Superior Court Clerk's office, Book A44, page 476.
- 45. Plat of the property of Miss Pink Heard Anderson, 48 acres in town of Danburg, Wilkes County, Ga., dated 3/1908.
- 46. Indenture dated 8/10/1910, Wilkes County, Ga. between Thomas V. Heard and Miss Pink Anderson, to 10 acres known as the "Talley place" in Wilkes County, Ga. Signed by T.V. Heard and witnesed by W.L. Sutton and W.A. Bunch, N.P. Recorded Superior Court Clerk's office, Book A46, pages 331 and 332., Wilkes County, Ga.
- 47. Indenture dated 3/8/1913, Wilkes County, Ga. between Pink H. Anderson and Fannie Lew Anderson; and D.J. Muse of Wilkes County, Ga. to 1.04 acres in village of Danburg, Wilkes County, Ga. Signed by Pink H. Anderson and Fannie Lew Anderson. Witnesses A.G. Anderson and B.M. Walton, N.P. Recorded Superior Court Clerk's office, Book A-47, page 280.

  =and= Waiver Note (promissory note) dated 3/8/1913, from Pink Anderson and Fannie Lew Anderson made payable to D.J. Muse. Marked paid in full-D.J. Muse Est. by L.L. Blackmon.
- 48. Promissory Note dated 1/11/1915, signed by Pink Anderson, made payable to The Citizens National Bank of Georgia. on reverse Transferred to D.J. Muse: 4/6/1915.

- 49. Indenture dated 11/28/1917, Wilkes County, Ga. between Mrs. R.J.McNeill and Miss Pink Anderson to the undivided 1/5 interest in that tract of land in village of Danburg, known as the homeplace of Mrs. Fannie H. Anderson. Signed by Mrs. R.J. McNeill and witnessed by C.R. Ramsey and Stern S. Sale. Recorded Superior Court Clerk's office, Book A 49, page 503, Wilkes County, Ga.
- 50. Mortgage Note dated 9/3/1918, signed by Pink H. Anderson made payable to Mrs. A.M. Blackmon. Witness B.F. Turner, N.P.
- 51. Security Deed dated 10/21/1921, Wilkes County, Ga. signed by Miss Pink Anderson to Peoples Bank, Tignall, Ga. to that tract containing 100 acres being part of the Gartrell field. Witnessed by W.P. Dill; P.O. Gill, N.P. Recorded Superior Court Clerk's office, Book A 54, page 275.
- 52. Warranty Deed dated 3/22/1924, Wilkes County, Ga. betweenPink H. Anderson and The Citizens National Bank of Washington, to 236 acres known as the "Griffin place" and 33 1/3 acres known as the old Caldonia Turner place". Signed by Pink H. Anderson and witnessed by Sarah H. McMehen and Geo. W. Mulligan, N.P. Recorded Superior Court Clerk's office, Book A 56, page 40.
- 53. Fi Fa dated 2/4/26, issued against properties of Miss Pink Anderson and Miss Fannie Lew Anderson as marker and endorser. Said property being that tract located in the 178th District, G.M. partly with the corporate limits of Danburg, containing 100 acres and being known as part of the Gartrell field. Execution satisfied 5/11/1926.
- 54. Indenture dated 6/5/1928, Wilkes County, Ga. between Geo. M. Walton, Sheriff of Wilkes County, Ga. and Wilkes County. Property was levied upon for taxes and exposed to sale, after proper advertisement and sold at said sale to Wilkes County. Said property containing 30 acres, in the 178th District, G.M. on the Washington-Danburg road about ½ mile S.W. of Sandtown or Hyde. Signed by Geo. M. Wmilton, Sheriff. Witnessed by M.B. Smith and F.E. Callaway, Superior Court Clerk. Plat attached. Recorded Superior Court Clerk's office, Book 58, page 92.
- 55. Sheriff's Tax Deed dated 3/5/1930, Wilkes County, Ga. to 32 acres, 178th District, G.M., being levied upon as the property of Miss Pink Anderson. Said property bought at public sale by S.A. Ware. Signed by Geo. M. Walton Sheriff. Witnesses C.E. Branham and B.C. Chency, N.P. Recorded Superior Court Clerk's office, Book A 58, page 505. -and- Plat of 32 acres of property surveyed for taxes belonging to Miss Pink Anderson, dated 2/1930. J.P. Bradley, County Surveyor.
- Quit Claim deed dated 11/30/1934, Wilkes County, Ga. between Mrs. S.A. Ware W.N. Ware and J.H. Ware and Miss Pink H. Anderson to 32 acres conveyed by Geo. M. Walton, Sheriff to S.A. Ware. Signed by Mrs. S.A. Ware, W.N. Ware, and J.H. Ware. Witnesses J.T. Dunaway, B.L. Dunaway and T.W.Bell, J.P. Recorded Superior Court Clerk's office, Book A 60, page 543.

- 57. Indenture dated 11/26/1934, Wilkes County, Ba. between Wilkes County acting by and through J.W. Callaway, Chairman Board of Commissioners; and B.I. Cheny, Clerk -and- Pink Anderson to 30 acres, located in 178th District, G.M., on the Washington-Danburg Road. Being the same land conveyed by Geo. M. Walton, Sheriff to Wilkes County, dated 6/5/1928. Signed by J.W. Callaway, Chairman Board of Commissioners and B.I. Cheney Clerk. Witnesses N.A. NcNekin and R.H. Pharr, Clerk Superior Court. Recorded Superior Court Clerk's Office, Book A 60, page 543.
- 58. Listing of notes and interest from Miss Fannie Lew SAnderson, Miss Pink Anderson and Mrs. F.H. Anderson on D.J. Muse store account form.

# BARKSDALE, N.G. (Married Mary Anderson 12/14/1819 - Wilkes County Records, page 326.)

- Conveyance of ½ interest in store house wherein Barksdale, Jones and Quinnodid business, dated 1/2/1856, Wilkes County, Ga. between Thos.A. Barksdale and J.L.H. Willis, Administrators of N.G. Barksdale estate and John L. Anderson. Signed by T.A. Barksdale and James H. Willis, witnesses by E.W. Anderson, J.P. (Not recorded)
- 60. Conveyance of houses and premises known as Temperance Hall, house and workshop occupied by R.T. and J.P. Watson and the Collins house from Thomas A. Barksdale and James H. Willis, Administrators of N.G. Barksdale estate to John L. Anderson. Dated 3/13/1856. Witnessed by W.D. Quinn, W.B. Norman and Geo. W. Anderson. (Not recorded)

#### BENSON, JOHN (Estate)

61. Indenture dated 2/5/1856, Lincoln County, Ga. between Edward R. Anderson, Adm. of John Benson estate (late of Nincoln County, Ga.) to John L. Anderson to property sold at public outcry before the courthouse door in Lincoln County, Ga., and described as follows: Said tract being located in Lincoln and Wilkes Counties, containing 336 acres, adjoining lands of N.G. Barksdale and John C. Hunnicutt subject to a widow's dower. Witnesses - B. J. Quinn, J.S. Walker and John A. Truslow, J.P. (Not recorded)

#### FORTSON, JULIA T.

62. Receipt from John H. Fortson, for Julia T. Fortson, formerly Julia T. Anderson in full of claims against John L. Anderson, Guardian. Dated 5/23/1866. Signed by John H. Fortson and witnessed by G.G. Norman, N.P. Recorded Superior Court Clerk's office, Book 56, pgae 440, Wilkes County Ca

# HEARD, JESSE

63. Quit Claim deed dated 4/16/1889, Lincoln County, Ga. Batween/Joseph F. Matthews and Tesse T. Heard to that tract of land in Lincoln County

John L. Anderson Page - 9

Item 63 continued -

containing 100 acres and being known as part of the Benjamin Mill tract.

Signed by J.F., Matthews and witnesses by P.H. Tally, R. Booker and
S.K. Wynn, N.P. Recorded Superior Court Clerk's book 0, page 404,
Lincoln County records.

## HEARD, JOHN A.

64. Administrator's Deed dated 11/15/1877, Wilkes County, Ga. between J. Dudley, M. DuBose, Adms. of John A. Heard estate, of Wilkes County, Ga. and John L. Anderson to that tract of land and mills situated in Wilkes County, Ga. containing 10 acres, being same tract conveyed from Wm. W. Jones to John A. Heard 10/14/1859. Signed by D.M. DuBose, Administrator John A. Heard estate. Witnessed by A.W. Hill, N.P., and Geo. Dyson, Clerk Superior Court. Recorded Superior Court Clerk's office Book 13, page 288.

#### HEARD, J.T. & COMPANY

- 65. Bond for Title, dated 3/24/1893, Wilkes County, Ga. from J.T. Heard and F.H. Anderson to J.M. Harper for good and sufficient titles to tract of land known as W.R. Brady place containing 152 acres, known as the Hinton place. Signed by J.T. Heard and F.H. Anderson. Witnesses S.K. Wynn, N.P. (Not recorded)
- 66. Bond for Title, dated 1/27/1894, Wilkes County, Ga. from J.T. Heard & Co. to J.M. Harper for good and sufficient title to tract of land being known as the W.R. Bradley place, containing 100 acres in Wilkes County, Ga. Signed by J.T. Heard & Co. Witnesses S.K. Wynn, N.P. (Not recorded)
- HEARD, THOMAS A. (Estate) Thomas A. Heard married Mary Bailey 3/8/1821, Wilkes County marriage book 1806-1834, page 186.
- 67. Indenture dated 11/?/ 1858, Wilkes County, Ga. between Thomas Anderson and Thomas A. Heard, of the same county, to that tract containing 17 acres on waters of Fishing Creek, adjoining lands of Anderson, Law and Heard. Signed by Thomas Anderson and witnessed by Felix Thurmond, Boligg A.Lane and John A. Heard, J.P. (Not recorded)
- 68. Indenture dated 1/7/1868, Wilkes County, Ga. after Order from and due notice, between John L. Anderson, Administrator of Thomas A. Heard estate; and Mark L. Heard to that tract of land containing 985 acres, known as the Anderson tract. Signed by John L. Anderson, Adm. Witnesses-J.T. Adams, G.W. Muse, and E.W. Anderson, J.P. Recorded Superior Court Clerk's Office, Book 57, page 528.
- 69. Indenture dated 1/7/1868, Wilkes County, Ga. after Order from Ordinary and due notice; between John L. Anderson, Administrator Thomas A. Heard estate and Mark L. Heard to that tract of land containing 500acres known as the "Lane Tract". Signed by John L. Anderson, Adm. Witnesses-J.T. Adams, G.W. Muse and E.W. Anderson, J.P. (Not recorded)

70. Indenture dated 1/7/1868, Wilkes County, Ga. after order from Ordinary and due notice; between John L. Anderson, Administrator Thomas A. Heard estate; and Mark L. Heard to that tract of land containing 200 acres known as the "Griffin Tract" and signed by John L. Anderson, Adm. Witnesses - J.T. Adams, G.W. Muse and E.W. Anderson. (Not recorded)

#### JEFFCOAT, MRS. A.S.

71. Security Deed dated 1/13/1905, Sumter County, Ga. signed by Mrs. A.S. Jeffcoat, of Sumter County, Ga. to Mrs. E.A. Williams of Sumter County, Ga. to that tract of land being in the City of Americus, Sumter County, Ga. designated as lots 1-7, Block 1, situated thereon a house being known as the "Block residence". Witnesses - Hattie L. Patterson and Mrs. A. Williams. (Not recorded)

#### JONES, TOLIVER

72. Sales agreement dated 12/3/1855, Wilkes County, Ga. entered into by Toliver Jones conveying all his interest in the store house and lands on which it stood, known as the Barksdale & Company store in Danburg, Ga; to John L. Anderson. Witneses - Willis H. Lindsey, G.S. Muse and John A. Truslow, J.P. Recorded Superior Court Clerk's office, book 56, page 67.

# JONES, WILLIAM M.

- 73. Indenture dated 10/16/1855, Wilkes County, Ga. between Wm. M. Jones of Wilkes County and John L. Anderson of the same county, to that tract of land in the village of Danburg, known as the "Ally lot". Signed by W.M. Jones, witnesses E.M. Roberts and E.W. Anderson, J.P. Recorded Superior Court Clerk's Office, Book 56, page 66.
- 74. Bill of Sale from W.M. Jones for his Smithshop, tools and workshop and lot of land whereon the houses were situated to John L. Anderson. Dated 11/30/1855. Signed by W.M. Jones. Witnesses Wm. Q. Anderson, Daniel H. Standard and John A. Truslow, J.P. Recorded Superior Court Clerk's Office, Book 56, page 66.
- 75. Indenture dated 12/5/1857, Wilkes County, Ga. between William M. Jones and George W. Anderson, both of Wilkes County, Ga. to that tract of land known as the "Danforth house & lot" being in village of Danburg. Signed by W.M. Jones and witnessed by Daniel H. Standard, Wm. Q. Anderson and John A. Truslow, J.P. Recorded Superior Court Clerk's office, Book 56, page 115.
- 76. Certified copy of Indenture dated 6/7/1857, Wilkes County, Ga. from James W. Nelms to William M. Jones to that tract of land situated on Fishing Creek, containing 908 acres and water privileges for the purpose of running the mill on said land. Signed by J.W. Nolan(?), witnesses John H. Walton, and C.C. Norman, Ordinary. Recorded Superior Court Clerk's office, Book 56, page 161, and certified by P. C. Callaway, Clerk.

#### McLENDON, FRANCIS

- 77. Indenture dated 2/28/1861, Wilkes County, Ga., between Frances McLendon and Frances W. Stribling, both of said county, to that tract of land containing 12 acres in Wilkes County, Ga. Signed by Francis McLendon and witnessed by Thomas V. Lowe and E.W. Anderson, J.P. Recorded Superior Court Clerk's Office, Book 56, page 373, Wilkes County, Ga.
- MOSS, JOHN (Teacher? Administrator and heir of Alexander Moss estate, Wilkes County Records, page 297.)
- 78. Indenture dated 8/13/1847, Wilkes County, Ga. between Daniel H. Standard and Daniel Shumate to his interest in remainder of dower conveyed to Mrs. Sarah T. Moss, formerly, now Mrs. Sarah T. Gartrell, from the estate of John Moss of Wilkes County, Ga. Signed by Daniel H. Standard and witnessed by M.L. Anthony and Benjamin Smith, J.P. Recorded Superior Court Clerk's office, Book 222 (QQQ?), page 120.
- 79. Release dated 8/19/1847, Wilkes County, Ga. between John S. Moss and David Shewmate for his interest in the remainder of dower conveyed to Mrs. Sarah T. Moss, formerly, now Mrs. Sarah T. Gartrell from the estate of John Moss, deceased. Signed by John S. Moss and witnessed by J.M.L. Anthony and Benjamin Smith, J.P. Recorded Superior Court Clerk's office, Book(QQQ?) 222, page 120.
- 80. Release dated 10/6/1854, Wilkes County, Ga. between Toliver Jones and John C. Walton to his interest or claim which Daniel M. Standard, Sydney Moss and John S. Moss in the dower of Sarah H.T. Moss in the estate of John Moss. Signed by Toliver Jones and witnessed by B. Barksdale, John W. Matthews and John B. Collins. (Not recorded)
- 81. Release dated 6/14/1858, of Joseph Gartrell and Sarah H.T. Gartrell formerly Sarah H.T.Moss) widow of John Moss in due consideration conveyed to Sarah H.T.Gartrell as dower in John Moss's estate. Signed J.M. Gartrell and S.H.T. Gartrell. Witnesses Harriet T. Danforth, and Wm. M. Reese, N.P. Affidavit by Sarah H.T.Gartrell as to her freedom in signing above. Witnessed by Wm. Reese, N.P. and Certification by W.M. Reese, N.P. validating Mrs. Sarah H.T.Gartrell's above statement. (Not recorded)
- 82. Release dated 6/15/1858, Wilkes County, Ga. between Dudly Jones to John H. Walton, to his right or claim to a tract of land conveyed to Sarah H.T.Gartrell as her dower from estate of John Moss. Signed Dudley Jones, and witnessed by Daniel H. Standard, Thos. V. Lowe and John A. Truslow, J.P. (Not recorded)

#### MOSS, LYDNY H.

83. Indenture dated 1/4/1848, Wilkes County, Ga. between Mark S. Anthony, Guardian for Lydny H. Moss, minor; and Daniel Shumate of Wilkes County, Ga. to his interest or claim to the remainder of dower laid out to his mother, Sarah H.T. Gartrell, formerly Mrs. Sarah H.T. Moss. Signed by Mark S. Anthony, Guardian. Witnesses - Kimbrow L. Turner and B.J. Quinn, J.P. Recorded Superior Court Clerk's office, Book 222 (QQQ?), page 198.

# MUSE, D. J.

- 84. Warranty Deed dated 9/2/1907, Wilkes County, Ga. between Mrs. F.H. Anderson and D.J. Muse, both of Wilkes County, Ga., to 380 acres of land at Hyde, Ga. bounded by peroprty of Standard, Ware, C.M. Heard, Lindsey, and Standard. Signed by F.H. Anderson and witnessed by: P.H. Anderson and W.T. Huguley, N.P. Recorded Superior Court Clerk's office, Book A 44, page 599. -also- Attached, Waiver Note, dated 9/2/1907, signed by F.H. Anderson, made payable to D.J. Muse. Witness-W.T. Huguly, N.P. -and- Mortgage Lien, dated 2/15/1913, Wilkes County, Ga. Signed by F.H. Anderson, made payable to D.J. Muse. Property held as collateral and described as follows: 380 acres at Hyde, Ga. in 178th G.M.District, Wilkes County, Ga. Witnesses B.M. Walton, N.P. and Pink Anderson. Recorded Superior Court Clerk's office, Book A 47, page 298.
- 85. Quit claim deed dated 11/16/1916, Wilkes County, Ga. between Mrs.Annie M. Blackman, Adm. D.J. Muse estate; to F.H. Anderson to 380 acres at Hyde, Ga. in the 178th G.M. District. Witnesses: J.M. Harper, B.F. Turner, N.P. Recorded Book, A 49, page 21.
- 86. Quit claim deed dated 11/16/1916, Wilkes County, Ga. between Mrs.Annie M. Blackman, Adm. D.J. Muse estate; and Pink H. Anderson and Fannie Lew Anderson to 1.04 acres in village of Danburg. Witnesses: J.M.Harper and B.F.Turner, N.P. Recorded Superior Court Clerk's office, Book A49 page 22, Wilkes County, Ga.
- 87. Warranty Deed dated 4/14/1919, Wilkes County, Ga. between Mrs. Annie M. Blackman and Miss Pink and Fanny Lew Anderson to property in Danburg known as school house lot, containing ½ acre. Witnesses, L.L. Blackman and B.F. Turner, N.P. Recorded Superior Court Clerk's office, Book A 51, page 72.

#### PORTER, WILLIAM

88. Receipt made to William Porter, dated 3/30/1859; Columbus (Ga.), for purchase of slave named Ben. Signed by Norris & Tumlin for Harrison and Pitts (Auction and Commission Merchants and Negro Brokers).

# QUINN, WM. D.

89. Indenture dated 12/27/1858, Wilkes County, Ga. between Wm. D. Quinn and John H. Walton, both of Wilkes County, Ga. to property located in village of Danburg bounded by lands of Anderson, Whatly, McLendon, Lowe and the Petersburg Road. Witnesses: F.M. Stribling and T.H. Psalmonds and Jun.A. Truslow, J.P. (Not recorded

# SUTTON, WILLIAM

90. Plat of Estate of William Sutton as surveyed for Jno. L. Anderson dated 10/27/1879, A.W. Shrapshire, C.S.

# THURMON, BENJ. (Son of Wm. Sr.? See Wilkes County Records, page 89)

91. Indenture dated 8/8/1872, between Benj. Thurmon and Z.W. Anderson both of Wilkes County, Ga. to that tract of land containing 10 acres adjoining lands of J.M. Booker, Jno. L. Anderson and G.W. Aldrich. Witnesses - S.K. Wynn, W.A. Quinn and J.W. Walton, J.P. (Not recorded)

#### WALTON, JOHN H.

- 92. Indenture dated 9/14/1863, Wilkes County, Ga. between John H. Walton and Wm. T. Anderson, both of Wilkes County, Ga., to a certain house in viliage of Danburg known as "Truslow-Taylor shop" with right to move said house 5 10 feet either up or down street. Witnesses G.W. Muse and E.W. Anderson, J.P. (Not recorded)
- 93. Indenture dated 9/6/1869, Wilkes County, Ga. between J.H. Walton and Mrs. H. Binns, both of Wilkes County, Ga. to a lot containing 10 acres adjoining J.M. Booker and R.T. Walton. Witnesses G.W. Muse and E.W. Anderson, J.P. (Not recorded)


# WILKINSON, J.J. (See p. 313, Wilkes County Records, Pleasant Wilkinson)

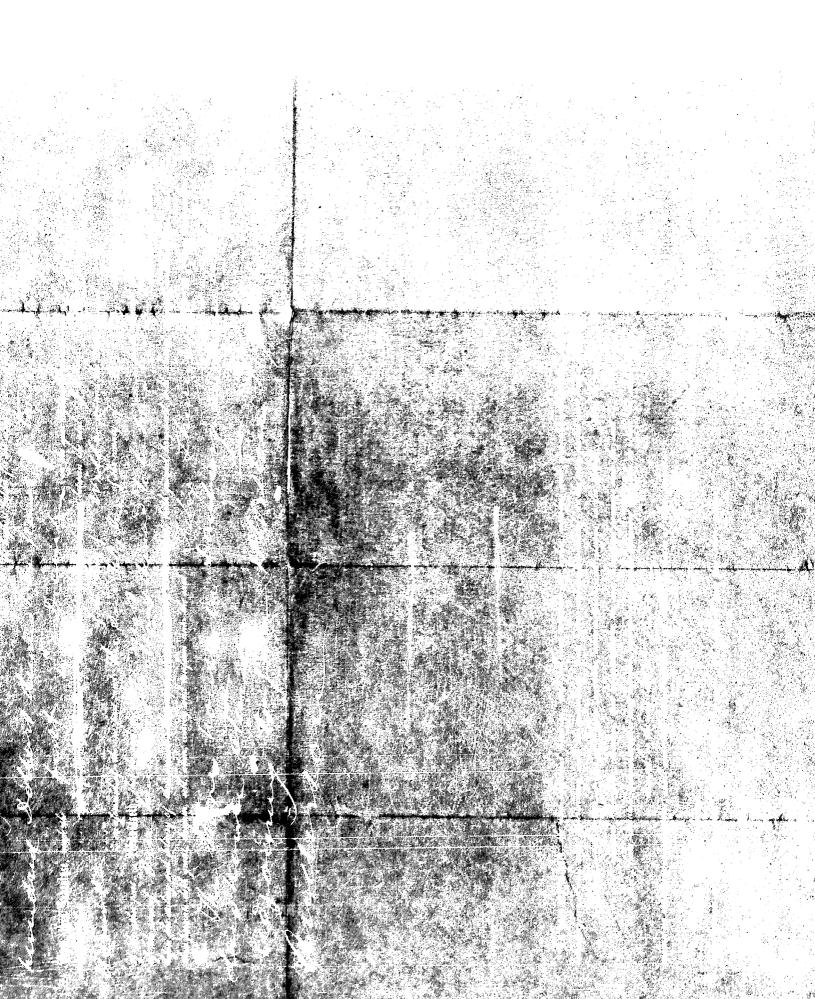
94. Warranty Deed dated 1/7/1924, Wilkes County, Ga. between Pink Anderson and J.W., J.F. and W.H. Wilkinson, Administrators J.J. Wilkinson estate, Wilkes County, Ga. to the following property given as security for debt; all that tract known as "old Anderson tract" containing 290 acres and 2/5 undivided interest in 22½ acres in Danburg. (Note: J.W. Wilkinson one of the administrators, lived in Curry County, New Mexico.) Witnesses: G.P. Tinsenberry(?), F.H. Collee, N.P. -on reverse- Transfer of interest in above estate from J.F. Wilkinson, WoH. WILKINSON and J.W. Wilkinson to Mrs. Carrie Wilkinson Fortson, Mrs. Loubelle Wilkinson, BoBo, J.W.Wilkinson, Mrs. Telma Wilkinson Dill and Mrs. Ethel Wilkinson Fortson; dated 9/1/1925. Recorded Superior County Clerk's office, Book A 53, page 253.

# MISCELLANEOUS

95. Newspaper clipping from McComb Enterprise Journal, Dec. 12, 1962. "Twin Sisters Share Party on (75th) Birthday". Mrs. J.J. Bulloch and Mrs. J. Rex Porter of Crystal Springs. Mrs. Bulloch and Mrs. Porter were born in Copiah County (Mississippi). Mrs. Bulloch married in Magnolia and went to McComb (Mississippi) to live in 1921.

Add Heles Shermand Seed & Deed & Down way





John L. Anderson, aan. Edward R. anderson 1/1 /1818 Stole of Georgin } Wilkes Gounds Whereas the ordinary of the country of Wilkes, in the year bighten hundredt fifty Leven you The offication of John L Ander Son administrator of Chrost & Ander Son deceased, did forso an order for the Sale of the Veal estate of Said diceased here in oftendes cribed, Figal molice of said afflication haven first this state, two month previous to the gran ting of the order oforedoid) And where so the Said administrator of to B. Anderso as afore soid, having first given legot notice of the Said Sole + of the time + fluce there of me one of the fliblie Gozetts of this State to wit Washington Joseph of the door of the court house in the county of with did on the Sixt dry of November in the year leighten hundred + Seventy Seven at the flace of fublice dolors the country of Wilker of one Soid, It fore to Sole of fublic outery undert by virtue of the order of ye soid the fremises herein often mentioned And where as the Soil frances were then there Knocked off to A. S. Anderson Who was the highest . Sidden for the Same at I for the Sum of Jefty dollars This midenture made the first day of Januar of

in the four of our doyd bightion hundred be eight between the boid you for the wise admit Strator of the country of freshes + the State of read And s one forts of Ad Anderson of the county his her wilkist State afore Soid of the other fort Witnesseth that the Said advanished to ofore doid fort in consideration of the Sun of Stifty dollars in hand find at and firsting before the Severing & delivering, of these fresents, the receift where of is hereby olknowledged, hath granted borgoned sold, aluned conveyed t conformed t by these fresults dock grant, borgon, Sell, alien, contest confiner unto the Laid AS Anders his heirs + assigns all that tractor lot of Son adr land (K nown as the Sand Jown lot) being his has afort of the dower of Mrs & Je Anderdon lust- A deceased) Contaming (9/2) Nine + one half Signed Acres More or fiss Adjorming lands of John LAnderson + Z W Mavet to hold the soid borganied fremises with all + Singulor the rights membro + offertinance there of wholsowers, to the Soid framises being belonging or in any wase offertaming, with the ! Jesnanders Vinto, usues & frofits there of to the only from use benefit or behoof to him the Said A Studendo his heirs

tun hundrettberg the cutost administrates the st the State of mail And the Said administration of the lesson of the courty his him secutors + administrators the sec id of the other fort bongamul fremises unto the Soil to of administration of framewood A & Anderson his herris recon ederation of the Sum + administrators + assigns against acc and find of and fixtons claiming by forom or under the Soid & R Anderson deceased of vering, of these here of is hereby the Soid administration of ore Soid but auted borganied a fainst no other ferdows wholever + conformed + by these Short + will forever war rant + defined your Sell, alien, by virtue of thise fresents the Loid AS Anderson In soithers where of the Loid you I had hot tractor ful of Son administrator both fire unto det his his hand + officed his deal the day + yes Lown lot being Mrs J. J. Anderdo lust musioned ofore ) Nine tone half Signed Sweld + delivered ju plants W. P. Brudford Bland & Resident Adjorming lands W Anderda Soid borganid ulon the rights him of wholsower, ing belonging or very, with the est frofits there of benefit or behoof erdo his peirs

. 9

Edward R. Andies 1/1/1878 tale of Grozin & Wilkes County &
Where as the ordinary for the county of Wilkes, in they year leighten hundred fifty Seven reford the office cotion of John Anderso administrator of ledword & Anderson diceosed, did fass an order for the Sale of real lestel of Doid deceased peremofter described Legal Molice of Such offlication haven first this Slote two months friown to the granting of the order ofore Soid) And whereas the Said administrator of to R. Ander Son as afore Soid hooing first given Legal notice of the Sound Solet of the time of flace there of in one of the fublice Gazetts of this State to wil: Washington go County of Wills did on the Sixth day of Non in the for leighten hundred Seventy Seven the flace of fublic Sale in the County of Will afore Soid, I fore to Sole of public buteryun by virtue of the order oforwood, the fresh isis person often mentioned And whereas the Soid friends were then I then Knocked off to A.S. Asides Son Woho wood highest bidden for the Same at + for the Son of Seven teen hundred + Fin dollars (17/000)

This Indenture made the first day of Joney in To have the year of our Lord beighteen hundred & Severy with al fifth the Said John Studenson administrator officts of the Country of the Said of the South of the Said of the Said of the South of the South of the Said of the Julies of the Said of the Julies of the Said of the Said administrator of frofer of Seventien hundred & Fin dollars mhand + adm. faid at + before the Sellingt delivering of these And fresents, the receift when of is there by his he selknowledged, hatthe granted, bargained, Said to fold, aliened, conveyed + confisced + by their A & And fresh doth grant bargain, dell, alien, lors + a convey to confisce the south that the cease or for of land known as the bome tract but a being afort of the down of Most that Micease the deep down of the Some tract but a decine of containing one hundred minty winter acres money Less, Adjoining lands of the winter eight the Said John & Anderson administration offerte virtu acres monor Less. Adjorning lands of In wis I, W. Anderson, John & Horlson, John administ Smith + Soid John LAnder So + office. Beginning at the cross Todes + Quanty & 38/16 troned , 3622 channestake. Thence & 48/26 2126 chains to Stake Synch \$ 68/26 7.80 chais to Pine . There & 54/2 1 6820 Chois W.P. Bro to Rock. Thince N47º m 1250 chais to Rock Thence N/2 1 730 ch airs Stoke N 15 8 6 5 75 chains, 1 16 1165 NIAN 1305. N 21/ 3 8 65 Chous to be juning.

ist day of Jeansym To havet to hold the Soid bargamed freme hundred + Severy with all + Singular, the right members + Son administration offertenences there of whotsoever, to the tole of our Said fit soid fremises being, belonging on in any the country of Wille wise offer laining, with the remainder of the visit of its there of to theory administration or frofer use benefit or behoof of him the crotion of the San Said A. Anderson his heirs executor in dollars in hand + administrators + assigns in fur Simple + delivering of these And the Said administrator ofore Sois in of is there by his him secutorest admissistrators to ted, borgamed, Said borgamed, fremises unto the Soid 'onfried+ by these A & Anderson his his yecutors administra in, Sell, alin, trist assigns a junist all fursous claiming by from or under the Soid & & Anderson the Soid ASA the ceased or the Loid administrator ofores is all that tract o the home track but against no other firson whotevers Shore I will forever worrant + defend by or of Mrs f F Anders virtue of these fresents undred minty my lands of In withis where of the Said to LAnders Horson, John, des So administrator hath here unto Set his hand t officed his Seal the dayt you lost must ox 0 unny 838/16 Signed Sevled + delivered in formand of the Sevent of the Manuary of the Senders 2125 chains to Stake 2 854/2 1 6820 Chois ous to Rock I honce 3 chains . 1 188 1965 is to be juning .

o cir 100, Eyour \* 818 ner. 

9.5 anderson to John & anderson Wilkes County This Indenting made + Tentered with this the first day of fancis lighter Mundred & Seventy leight, between A Suders of the county of Wilkes + State of oversid of the one fort, I got I Ander De of the Same County + State of oresad of the other fort Wilneseth that the Soid Ad Anderde for + in consideration of the Sum of Heft dollar cosh in hand faid of the late Scoling t delivering of these fresents holk granted borg and toled olived conveyed confined + doct by these fresents Grant Sell oling cowoly & confine unto the Soid John & Anders I his hoirs all that fract or forced of land Known on the Sand Town fract being afort of the down of Mrs f & Ander So discord Contaming Nine tone half (9/2) Leres morror Fees adjoining lands of Joh & Ander In Tr. Angleren Joh At Frontons Is howet to hold the Soil barquind fremese with all + Singular the rights members + offrlinances there of wholsower to the Sois fremises being belonging or in any wise office laining with the remainder yends ison throfts there of to the only from use being to before of the Soid John & trulerde his his

vistretostarajus in fu Simple I AS Fidente his hus queutos Hassigus the borganied land to the Soid for I to der this ministrators + assign sagainst claiming by from or under I Andersh or any other first virtue of these fresuls nto det his houdt officed - duft year lu at mention do obor Edilwood

Cardin Book of the 20th of the 20th of the 20th of 20t Jeorgin With &

WARRANTEE DEED-Washington Gazette & Chronici This Andenture, Made this our Lord One Thousand Nine Hundred and between. of the State of part of the one part, and of the State of Erryala and County of part of the other part Witnesseth: That the said part fof the first part, for and in consideration of the sum of. Dollars, in hand paid, at and before the sealing and delivery of these presents, the receipt of which is hereby acknowledged, ha granted, bargained, sold and conveyed, and by these presents do grant, bargain, sell and convey unto the said part of the second part. The heirs and assigns, all that tract or parcel of land lying and being in

| -  | 4  |  | a  |                             |  |
|--|--|--|--|-----------------------------|--|
| of the State of  | eorgia   | and County of  | Milk   | les !                       | part. of the   |
| one part, and  |  | 0  |  |                             |  |
| ////07   | Masi   | Coffee   | Tope   |                             |  |
| of the State of  | rgia   | and County of  | W Lefter   | part /o                     | f the other part   |
| ~ / J  | the said part of t   | / '  | in consideration of  | f the sum of                |  |
| Two.   | Thouson  | <b>-√</b>  |  |                             | Dollars,   |
| in hand paid, at and be  | •  | •  | -  |                             |  |
| edged, haz granted,  |  |  | the second secon |                             | 1 1 2 1 2 1 1 1  |
| unto the said part of o  |  |  |  |                             |  |
| OS War a   | _ /  |  | by Wush  |                             | - III (c.)   |
| The second secon | by august  | \ \  | /  | ,                           | - 1 17 mg/   |
| the I had mon  | in Iffe as   | Sound by   | - 1  | . 1                         |  |
| Elelo office Will  |  | Jut, Also a  | A //   | - 0 /                       | 1 1/1/1/2  |
| · Dist. J. M. wi   |  | 7  | I worthy   |                             | ufird hy   |
| wrothy land  | 1 1 1  |  | Wynu co  | . V . // \/ !:              | the and  |
| acno vion  | Jan Kin  | 1 🔾  | Lof diesis to  | 1 1 - //                    | winen h  |
| JH. J.E.Wal  | 10   | Fran ru  | book 57 ja   | 4, 335,                     | In office  |
| Wielus Duß   | 0-0  | folk of our  | 1)   | J 1                         | 1  |
| druled to and  | (1) 10 1   | J. H. G  | . ~ / '  | Y,                          | The state of the s |
| bosents, Ili   | V   \ \ \ \ \  | infrancy a   | i) VI _  | the brown                   | isin   |
| Quetion 2  | 1/21 auth  | Julowin  | y notice   | Cu D                        | Dinzin.  |
| ,  | 4  | •  | 1 0  |                             |  |
| <ol> <li>III. avaiding T. (Sec. 1887) 57 (1994).</li> </ol>  | fold the said tract of   | To the second second second  |  | (in few 1, 31 \$5), 5 (2.1) | 大量   |
| nances thereof, to the s   | - 1 Table 1 Ta | With the same of t |  | 141                         | nent and behoof  |
| **: **: **: **: **: **: **: **: **: **:  | t.M. of the first part,  |  |  |                             | ill warfant and  |
| forever defend the right   | 284/4-1  |  | 1.1.2  |                             | THE CONTROL OF THE PARTY OF THE |
| heirs and assigns, again   |  | 1. 14 Table 1 1 1 1 1 1 1 1 1 1 1 1 1 1 1 1 1 1 1  | 1  | this                        |  |
|  | tol, The said part   | Lof the first part ha  | hereunto set   | ha                          | nd and seal ,  |
| the day and year above   | written.   |  | EM A   | uder.                       | 2 1 (06. S.)   |
| Signed, Scaled De  | livered in the Presence of   | 1: 400   |  |                             | (L. S.)  |
|  | wil  | the state of the s |  | 1000年6月1                    |  |

ERawinon GEORGIA, Wilkes Recorded in Book 40 Folio 420 491

GEORGIA, MALLA Left for Record

# BOND FOR TITLE-Bennett Printing House, Atlanta. STATE OF GEORGIA, COUNTY. KNOW ALL MEN BY THESE PRESENTS, That of the County and State aforesaid, part z of the Ruck T Farmer Low Works part to of the second part heirs and assigns, ment of whice well and truly to be made, the said part, Z of the first part hereby bind &\_ heirs, executors and administrators, jointly, severally and firmly by these presents, signed with in the year of our Lord One Thousand Nine Hundred. THE CONDITION of the foregoing obligation is, That whereas the said part so of the first part ha this day agreed to sell to the said part - of the second part a cercain tract or parcel of land situated, lying and Dollars, this day paid, the receipt whereof is hereby acknowledged, ...

| WHITE.   | & Recons  |
|--|---|
| KNOW ALL   | MEN BY THESE PRESENTS, That C, V, VVVVIII   |
|  | of the County and State aforesaid, part 7 of the  |
| first part, h  | eld and firmly bound unto Penk & Fame Lord Cladera  |
| 1  | part to of the second part heirs and assigns,   |
| in the penal sum of L  |   |
| for the month of   | well and truly to be made, the said part 2 of the first part hereby bind s_   |
|  | xecutors and administrators, jointly, severally and firmly by these presents, signed with   |
| $\sim$ $\sim$  | sealed with the seal this this day of Doen  |
| •  | One Thousand Nine Hundred Whence  |
|  | of the foregoing obligation is, That whereas the said part 5- of the first part ha sthis  |
| ,  | the said part 2. of the second part a certain tract or parcel of land situated, lying and   |
| being in the   | to There Rhors and Doucede  |
| being in the   |   |
| Soudo  | by the Daceboorg Kond on Stuck  |
| East   | of M. D. Une designother the free ter   |
| towal!   | a Aproth of Park lel strong   |
| 4/2-   | Lew Anderson & Contracción  |
| Durand   |   |
| Vac 7/10   | down more is her  |
|  |   |
|  |   |
| ***************************************  |   |
|  | · · · · · · · · · · · · · · · · · · ·   |
|  |   |
|  |   |
|  | Pg  |
|  | F3  |
|  |   |
| for the consideration or   | sum of Que Thursauel & Jenede her   |
| for the consideration or   | sum of Oute Thursault Jenaty 1226   |
| for the consideration or   |   |
| for the consideration or   |   |
| Ow Tru   | DODLARS, said sum to be paid as follows:  |
| Ow Tru   |   |
| Ow Tru   | DODLARS, said sum to be paid as follows:  |
| Ow Tru   | DODLARS, said sum to be paid as follows:  |
| Ow Tru   | DODLARS, said sum to be paid as follows:  |
| Ow Tru   | DODLARS, said sum to be paid as follows:  |
| Dollars, this day paid,  | DODLARS, said sum to be paid as follows:  |
| Dollars, this day paid,  | The receipt whereof is hereby acknowledged,  ments the said part 4 of the second part have given the promissory notes, dated  |
| Dollars, this day paid, for which deferred pays  | The receipt whereof is hereby acknowledged,  ments the said part 4. of the second part hat given the promissory notes, dated est at the rate of per cent. per annum from this date until paid, and stipulating  |
| Dollars, this day paid, for which deferred pays this day, bearing inter-   | The receipt whereof is hereby acknowledged,  ments the said part 4 of the second part have given the promissory notes, dated  |
| Dollars, this day paid, for which deferred pays this day, bearing inter-   | ments the said part 4- of the second part hat-given the rate of part shall pay attorney's fees and cost of suit, should suit be instituted.   |
| Dollars, this day paid, for which deferred pays this day, bearing inter that said part. 27 of the  | ments the said part 4 of the second part hat given the receipt whereof is hereby acknowledged,  ments the said part 4 of the second part hat given promissory notes, dated est at the rate of per cent. per annum from this date until paid, and stipulating e second part shall pay attorney's fees and cost of suit, should suit be instituted.  part 4 of the second part shall well and truly pay the said several sums of money at the   |
| Dollars, this day paid, for which deferred pays this day, bearing inter that said part. I of the Now if the said times specified, thep the   | ments the said part 4 of the second part hat given the receipt whereof is hereby acknowledged,  ments the said part 4 of the second part hat given promissory notes, dated est at the rate of per cant. per annum from this date until paid, and stipulating execond part shall pay attorney's fees and cost of suit, should suit be instituted.  part 7 of the second part shall well and truly pay the said several sums of money at the he said part 7 of the first part 2 bound to make and execute to the part 5 of the  |
| Dollars, this day paid,  for which deferred pays this day, bearing inter- that said part. Lof the  Now if the said times specified, thep the   | ments the said part 4. of the second part hat given the receipt whereof is hereby acknowledged,  ments the said part 4. of the second part hat given the promissory notes, dated est at the rate of per cant. per annum from this date until paid, and stipulating esecond part shall pay attorney's fees and cost of suit, should suit be instituted.  part 7 of the second part shall well and truly pay the said several sums of money at the he said part 7. of the first part 20 bound to make and execute to the part 5 of the said says a good and sufficient title to the above described lot or parcel of land;  |
| Dollars, this day paid,  for which deferred pays this day, bearing inter- that said part. 27. of the  Now if the said times specified, then the second part of 17. on an failure of the said.        | ments the said part 9. of the second part hat given the receipt whereof is hereby acknowledged,  ments the said part 9. of the second part hat given the promissory notes, dated est at the rate of per cent. per annum from this date until paid, and stipulating esecond part shall pay attorney's fees and cost of suit, should suit be instituted.  part 7 of the second part shall well and truly pay the said several sums of money at the he said part 7 of the first part 2 bound to make and execute to the part 5 of the assigns a good and sufficient title to the above described lot or parcel of land;  act. of the second part to pay the said sums of money, or either of them, at the threes |
| Dollars, this day paid,  for which deferred pays this day, bearing inter- that said part. 2. of the  Now if the said times specified, then the specified, then the said specified, then the said     | ments the said part 9 of the second part hat given the receipt whereof is hereby acknowledged,  ments the said part 9 of the second part hat given the promissory notes, dated est at the rate of per cant. per annum from this date until paid, and stipulating e second part shall pay attorney's fees and cost of suit, should suit be instituted.  part 7 of the second part shall well and truly pay the said several sums of money at the he said part 7 of the first part 20 bound to make and execute to the part 5 of the said part 50 of the second part to pay the said sums of money, or either of them, at the times obligation to be void and of no effect.                                     |
| Dollars, this day paid,  for which deferred pays this day, bearing inter that said part. I of the  Now if the said times specified, then the second part of I on an failure of the said In Witness W | ments the said part 9. of the second part hat given the receipt whereof is hereby acknowledged,  ments the said part 9. of the second part hat given the promissory notes, dated est at the rate of per cent. per annum from this date until paid, and stipulating esecond part shall pay attorney's fees and cost of suit, should suit be instituted.  part 7 of the second part shall well and truly pay the said several sums of money at the he said part 7 of the first part 2 bound to make and execute to the part 5 of the assigns a good and sufficient title to the above described lot or parcel of land;  act. of the second part to pay the said sums of money, or either of them, at the threes |

This indenture made this the 8th day of March 1913. between Earle R. Anderson of the County of Wilkes and State of Georgia, party of the first part, and Misses Pink H. Anderson and F. L. Anderson of the County of Wilkes and State of Georgia, parties of the second part,

WITNESSETH: - That the said party of the first part for and in consideration of the sum of One Thousand & Seventy
The & 00/100 (\$1072.00) Dollars, in hand paid, at and before
the scaling and delivery of these presents, the receipt wherepf
is hereby acknowledged, has arented, bargained, sold and conveyed, and by these presents does grant, bargain, sell and convey unto the said parties of the second part, their heirs and
assigns, all that tract or arcel of land lying and being in
said county and state, in the village of Danburg bounded on
the North by Danburg Road, on the East by lot of A. S. Anderson and the Augusta Road, on the South by F. L. Anderson and
on the West by lot of F. L. Anderson, containing one and four
hundredths (1.04) acres, more or less.


TO HAVE AND TO HOLD the said tract or parcel of land with all and singular the rights, members and appurtenances thereof, to the same being, belonging or in any wise appertaining to the only proper use, benefit and behoof of the said parties of the second part, their heirs and assigns forever in FEE SIMPLE. And the saidparty of the first part hereby covenants that he is lawfully seized of xsaid property and has a good right to convey it, and that it is unencumbered, and he hereby warrants and will forever defend the title to said property against the claims of all persons whomsoever.

IN WITNESS WHEREOF, the said party of the first part, the said Earle R. Anderson, has hereunto setthis hand, and affixed his seal and delivered these presents the day and year first above written.

Signed, sealed and deliverd in the presence of

Earle Th acheron SEAL

Ada Lang ford.
Thereway clark
Superior Court wiekes as Is



| GEUKGI                    | A—Wilkes County;   |
|---------------------------|--|
|                           | Sheriff of Said County and His Deputy and the Sheriffs of the of Washington—Greeting,  |
| · We Co                   | mmand You, That of the Goods and Chattels, Lands and Tene-   |
| nents of                  |  |
| E. R. O                   | inderson Maker - F. Alinderson & Mark  |
| Cooper                    | Pope Endorsers you cause to be made the sum of   |
| Se                        | ren hundred + 3/100 _ Dollars and  |
| -                         | Cents, Principal, and the further sum of Thirty y 7 /100   |
|                           | Dellara and  |
| interest un               | to the day of June 191 4 And also the  |
| micresi up<br>farthor car | n offerenty thrie Dollars and 12 Cents for attorney's  |
| food and th               | e further sum of Thirteen 4 75/100 — Dollars,  |
| lees and th               | Cons for Cast with interact on the principal cum from the  |
| und                       | Cents for Cost, with interest on the principal sum from the 1914, which at our City Court of Washington, said county,  |
| M7 1                      | 1917, which at our City Court of Washington, said county,  |
| :o-wit: On                | the June 12 1914,  |
|                           | 0 211 1 . 1 . 0 . 10   |
|                           | Is Washington foun and Banking 6   |
| - <del></del>             |  |
| recovered a               | gainst the said & R. Underson, maker -   |
| 7.7                       | H. anderson and mark Cooper Pops Endonsers   |
|                           |  |
|                           | of would for Deigoinal Interest Attornay's Figgs and Costs and   |
|                           | of record, for Principal, Interest, Attorney's Fees and Costs, and   |
|                           | we the several sums of money before the City Court of Wash-  |
| ington, on                | the 12 Monday in lapterally next, to render to the said  |
| 17                        | 0. A 0 A 11. 0   |
| Wo.                       | shing ton Joan & Banking Co  |
|                           |  |
|                           | al, Interest, Attorney's Fees and Costs aforesaid; and have you  |
| then and tl               | dere this Writ:  |
| Witne                     | sss the Honorable Will Wynna Judge of  |
| said Court                | this day of June 1914.   |
| 1 TATE                    | 20013inns Clerk  |
|                           | The state of the s |

Bank without secone to colley Colley to Colley Principal
Interest to For the Consideration of the forcer freeder. Finally there I food doleans out half of the above transfer entered 's on hen Ex Docker 11/5/14 For value received and without recourse we hereby transfer and assign the within Fifa and judgment en which it is based tegether with all our rights, interest, claim or demand therein to D.J. Muse, This April 6th 1915 hur fifa faced en fall Citisens National Bank, Washington, Ga.,

# State of Georgia,



County.

| The state of the s |
|--|
| This Indenture, Made this day of in the year of our Lord One Thousand  |
| Nine Hundred and Lifteen between E. R. Queservan   |
| of the State of Deorgia and County Wielles party of the  |
| first part, and Pliese H. Quelina  |
| of the state of Jean gire and County of Wiekers part of the second part  |
| Witnesseth: That the said part 1. of the first part, for and in consideration of the sum of  |
| Eight Her out x rafioo Dollars   |
| in hand paid, at and before the sealing and delivery of these presents, the receipt of which is hereby   |
| acknowledged has granted, bargained, sold and conveyed, and by these presents do grant, bargain,   |
| sell and convey unto the said partyof the second part heirs and assigns, all that tract or   |
| parcel of land lying and being in the undersaid on fifth intent in that  |
| Track or ferred of land lying their in sail county totate in the   |
| Village of Danow & Town les on the next by markington Down   |
| wed on the south a a. S. & 2. In Calendar on the sauce by  |
| estate of R. d. Fraction, Y are the wint by Metroville Road  |
| the Cerden. Petiovelrast also the undivided are fifted   |
| intended in that brack on facil of land in said county ratal   |
| Known as the anderson mice drast, containing 72 asses more   |
| or les, bounded on the revet by the mosting to Danding Road, one the   |
| tool by waid Pinte H. levelerson and on the south and word by him.   |
| FI H Consersow. Also the undivided one fifth interest in that track on   |
| forced of land in said county totale, containing 10 assur recom on   |
| leas tounded on the month by J. M. Buster VP. J. Thereston on the  |
| leadly estate or on the seach to PJ Thomas & said Cade's what I trevery as   |
| To save and to Bold the said tract or parcel of land, with all and singular the rights, members and  |
| appurtenances thereof, to the same being, belonging or in any wise appertaining to the only proper use   |
| benefit and behoof of the said part 7 of the second part   |
| Bud the Said part of . of the first part, for house heirs, executors and administrators, will war-   |
| rant and forever defend the right and title of the above described property unto the said part of the  |
| second part. Lu. heirs and assigns, against the claims of all persons whomsoever.  |
| In Witness Whereof, The said part 7. of the first part ha hereunto set   |
| hand and seal the day and year above written,  |
| Signed, Sealed and Delivered in the  |
| The service of the se |
| chestapepror logist (L. S.)  |
| (L.S.)   |
| TUDAL TO THE TOTAL TO THE TOTAL TOTA |

2/17/1898 OFFICE OF A COURT OF ORDINARY, WILKES COUNTY. Washington, Ga Freday 17th 1890 Walker County. To the Ordinary of Said County: By it known that P, the undersigned Farmy H. Anderson, the Surviving Widow of John L. Anderson late of Said County deceased, now within twelve months from the grant of Letters of Administration on the Eestate of Said John L. Anderson, do make This my election to take a Childo part of the real estate belonging to said John L. Anderson at the Time of his death in lier of my dower in Said real certate. Witness my hand & Seal this the 15: day of Frobrany 1890. Executed in The Presence of & J. H. Anderson (2. S.) 6. D. Be and J. 1. Wither County Court of Ordinary, At Chambers, Feby. 17th 1890.

Upon reading the above celection of Purs, Faunic Anderson
to Take a Childs part of healty in the Estate of her deceased husband
John L. Anderson Dt is ordered that said Election be centered on The minutes of This Court and that The original be filed away in this office with other Papers pertaining to said Estate. E. M. anThong, Irdinas.

these Estate in him of Bourse. E. M. arthon 17/2/850. other ony hand Flear -was see 1884, M. Bruns Merges, Wilkes bound bound of Indusory of do hindy carly, that the within no do thinks of tonest Copy of Chedron of hirs, the Colate of her truckond John L, Midorson of the Colate of her truckond John L, melonens that the Order of Count with nessons

This indenture made this the VV day of February in the year of our Lord one thousand eight hundred and ninety two between Fannie H Anderson widow and one of the heigh at law of John L Anderson late of said county decessed of the one part and S Phinizy J Phinizy and J Tobin all of Richmond County Georgia preschants and partners in trade duther business in the city of Augusta in said State under the firm hame and style of Phinizy & Company of the second part doth withess \ That the tirm of J Heard & Co of Danburg Wilkes County Reorgia which firm is domposed of J T Heard and said Fannie A Anderson Atand Indebted to said Phinizy & Company in the sum of \$5.30% 62 as evidenced by two certain promissary notes moth dared at Augusta Ga on the 16th February 1892 and due as fallows one note for \$2.643.75 on the 1st November 1892 and one pote for \$2,659.8 on the 1st December 1892 as by reference to and nowes will fully appear. Now this indenture witnesseth that five said fathie Winderson for and in consideration of the said kept due as laforesaid and for the better securing the payment of said two promissory notes amcording to the tenor and effect thereoff principal interest and attorny, fees as provided in said note and in further consideration of sum of \$10.00 to the said Fannie H Anderson in hand well and truly paid by the said Policy & Company execution of this deed the receipt whereof is hereby acknowledged she the said Fannie H Anderson has granted bargained sold and conveyed and by these presents doth grant bargain sell and convey unto the said Phinizy & Company their heirs and assigns the undivided one fifth interest which the said Fannie H Anderson has and holds as one of the five heirs at law of John L Anderson late of said county of Wilkes in the following described tracts

Naz

TAIR OF CROCAIA

The findenture hade this the first day of Fibrary in the year of our Lor and thousand adjet Burdred and alfaly two butwarm

2

C

of land owned by the estate of said John L Anderson to-wit All that tract of land in Wilkes county known as the Gartrell place containing three hundren & fifty acres more or less adjoining lands of W N Powell J M Booker and S K Wynn All that other tract of land in Wilkes county known as the Thurmond field containing one hundren acres more or less adjoining lands of J A Sutton and W A Thurmond All that other tract of land in Wilkes county known as the Griffin place containing two hundred acres more or less adjoining lands of Mrs F E Heard and John L Smith All that other tract of land in Wilkes county known as the Heard place containing nine hundred acres more or less adjoining lands of B F Barksdale and Mrs M C Lane All that other tract of land in said county of Wilkes known as the Lane place containing five hundred acres more or less adjoining lands of Mrs M-C Lane and E S Johns All that other tract of land in Wilkes county known as the Bently place containing three hundred acres more or less adjoining lands of M M Sims and Mrs E J Wootten All that other tract of land in Wilkes county known as the Thurmond place containing three hundred acres more or less adjoining lands of M L Heard S A Ware and others All that tract of land in Wilkes county known as the Anderson place containing two hundred acres more or less adjoining lands of John L Smith and others To have and to hold the said bargained undivided one fifth interest in said tracts of land unto the said Phinizy & Company their heirs and assigns to their own proper use benefit and behoof forever in fee simple Provided always and it is the express understanding of the parties and the true intent and meaning of these presents that if the said J T Heard & Co their heirs executors or administrators or either of them shall well and truly pay or cause to be paid unto the said Phinizy & Company their heirs or assigns the aforesaid sum of \$5.303.62 and interest and Attorney,s

Trace nouse thing three comments this across sone or then ALL COME LOUGH OF I WE IN MEDICAL TO HE THEN THE DAY OF STREET , tuar omore positio angues of acid desar b declerios forms.

fees according to the tenor and effect of said afore described two promissory notes then and from thenceforth as well this present indenture and the right to the property hereby conveyed as the said promissory notes shall cease and be void and of no effect anything therein contained to the contrary notwithstanding It is further agreed that the said Fannie H Anderson hereby waives for herself and her family all right to any homestead and exemption under the Constitution and laws of said State as against the debt hereby secured . In testimony of all of which the said Fannie H Anderson has this the day and year first aforesaid hereto set her hand and affixed her seal

in the presence of

Signed sealed and delivered (of 16. Anderson

(LS)

ATUSE POLICE A 182
FEB 1 1 1892
AND RECORDED IN
BOOK 12 FOLIO 172 State of Georgia, Wilkes Co FILED FOR RECORD, ¢

Printed and Sold by the Augusta Chronicle, Augusta, Ga.

# County. Chis Indenture, Made the in the year of our Lord one thousand between Caladana.

this Indenture, Made the Eleventh day of De cember in the year of our Lord one thousand eight hundred and hinely Three between Caladania Turner & Scenation

Tiener

of the first part, and Jesse J. Heart + F. W. ander

of the second part: Witnesseth, That the said parties of the first part, for and in consideration of the Three Hundred

& Thirty Three & Tim Doller,

to here in hand well and truly paid by the said parts of the second part, at and before the sealing and delivery of these presents, the receipt whereof is hereby acknowledged, have granted, bargained, sold, released, conveyed and confirmed, and by these presents do grant, bargain, sell, release, convey and confirm, unto the said parts of the second part,

former in fee Simple the following had of land a heart of land a heart of land about half or thou forults of a mile from Delhi conlaining thing (30) acres more or less, being land on which the failes of the find part reside & founded by lands White faits of the faites of the fait of lands of the faites of the fait fait fait also sell the faites of the Jenne to the faite feel of the faite fait fait fait seemed to be the faite of the from the fait of the faite of the fai

One red cow named solly Together with all and singular the rights, easements, ways, members, and appurtenances, to the said for the of land, being, belonging, or in anywise appertaining, and the remainders, reversions, rents, issues and profits thereof, and every part thereof. To Have and to Hold, the said fract of land, and all and singular the premises and appurtenances thereto belonging, as aforesaid, and every part thereof, unto the said part es, of the second part, their heis assigns forever.

And the said particof the first part, and their heir, all the said track of land, and premises aforesaid, and every part thereof, unto the said parties of the second part Cherchen at and assigns, against Cloum or class the said parties of the first part, and a ganish the claim or cla and all and every other person and persons whomsoever. shall and will warrant and forever defend by these presents. In Witness Whereof, the said particof the first part have hereunto set thei hands and seals, the day and year first above written.

reis of hereby


7/25/1895 1

| Was  | shington          | Loan ai         | id Bank     | ing Co.           |
|------|-------------------|-----------------|-------------|-------------------|
|      | Wasi              | имстом, Са.     | Tyla 22     |                   |
| To T | his Bank holds    | ort.            | fx<br>Tours | 011 YOU           |
| Join | 8 48 and on other | exchange accord | 1 Cil       | \$ 0. <del></del> |

Please give it your prompt attention.

Respectfully,

BOYCE FICKLEN, CASHIER.



.//,45344( Southein Stutual Insurance Company. verived of Pro L. Dollars, being the renewal premium o Premium 8 7/3 Thousand Dollars, insured under Police No. 61455 , which is hereby continued in force until the  $\mathcal{J} \propto \mathcal{O}$ dayof Sof Combin 1907 at noon. Billups Phingy Preside. Not valid unless countersigned by the duly authorized Agent al Washington, 6a. IHACIdeman Syent. Mr a fing for the deft 30. 1906 m. T. H. Auderson. Danking Sin. Dea Mudain I received the wheele & formanding du receibl. I have been absent a sond deal from Washiclied fri Oute Plecer authum e Once are to endone the Dudend Derile ign you Ha Serih, when endoned, pays Learn cash due, for which you sear theck-13.30 hein hul SH Hardeman

# QUIT CLAIM DEED.

8. R. Anderson F. L. Anderson P. H. + Etile Fuderson

то

Mrs F. H. Anderson

Clerk's Office Superior Court,

Left for Record at \_\_\_\_\_\_o'clock \_\_\_\_ M.

Oct-6= 1906

Recorded in Book A 44 Folio 473

Oct 6 1906 A Barrett Clerk

sewe

John L. anderson, Est.

|  |                                 | QUIT CLAIM DEED-Gazette                           | Print. 11-14-03 500   |
|--|---------------------------------|---|-----------------------|
| State of G   | eorgia, Wilhe,                  | County.   |                       |
|  | 1                               | D. D.   |                       |
| THIS INDENTURE,  | Made thisday ofd                | Nineteen Hundred a                                | nd Jed                |
| between Mrs. H.  | Millersun                       |   | of the one part       |
| and Po F. L.   | Hand Estell                     | Gullersun   | of the other part     |
| Witnesseth, That the s   | The same of the same of the     | and Estile ande                                   |                       |
| for all in consideration of th   | e sum of Seven                  | Thursund  | Dollars               |
| cash in hand paid, the receipt   | whereof is hereby acknowledged. | hath bargained and sold, and by these             | presents do remise,   |
| release and forever quit-claim   | to the said AN Aus              | lessuri   |                       |
|  |                                 | the said & B PH HL and                            | Estelladerson         |
| THE STATE OF THE S |                                 |   |                       |
| the fallaning,   | Laty of land C                  | realed in the ams                                 | ion of the            |
| 1 (Millersun   | Esstato Deser                   | shed as follows                                   | Lot Word              |
| ( Cantaing )   | 1930 acres Jain                 | neg lunds of He                                   | and and Suften        |
| and South and IV   | inthe Su to Millerde            | estimated & Col                                   | eto cold le           |
| en Ceart by JIL  | Ruderson / John                 | weh L Demdand                                     | Meyen                 |
| and Il & Heary   | C. Lat No 11 Can                | turning 278 acres                                 | Janua la              |
|  |                                 | with on Month It                                  |                       |
|  |                                 | Ruch Bertylete                                    |                       |
|  |                                 | welllace Cente                                    |                       |
|  |                                 | can Sunth an Du                                   |                       |
|  |                                 | · WB Lindsey, un                                  |                       |
|  |                                 | autary 6140 Cere                                  |                       |
|  |                                 | well of Mas & B Week                              |                       |
| en PaRW N Pa   | well an South                   | En allers un Mitt                                 | UN Pawier             |
| and one Get B  | man as the was                  | de lat Carlainy                                   | 15/4 acres            |
| James Land   | of B. Wulling an                | Exist an west                                     | and latin             |
| Tou Warth Heurs ( + s  | attan en Sunth                  | Mrs SBWallin and Ex                               | A A S auders          |
| With all the rights, members and app   | ourtenances to said Olsses      | Led Praparlo                                      |                       |
| The figures, members and app   | in any wise appertaining or be  | longing   |                       |
|  | G. F. n.                        | Jan S   |                       |
| TO HAVE AND TO H   | TOLD The said                   |   |                       |
| to the said  | 76 D11 100                      | t a - 0 - 1                                       | heirs and assigns,    |
| so that neither the said 6.2.  | HA Mund Cos                     | all anderson                                      |                       |
| nor heirs, nor any other person or pe  | rsons claiming under            | shall at any time hereafter, by any way or means, | have, claim or demand |
| any right, title or interest, in or to the   |                                 | Zard  |                       |
| or its appurtenances, or any part the  | 10/11/10/                       | PH and Comme Com                                  | Cerson                |
| IN TESTIMONY WHE   | 1                               |   |                       |
| ha A hereunto set ALLA DELIV   | hand affixed WWW seal the day   | y and year above written.                         |                       |
|  | nolle )                         | L. M. lendura.                                    |                       |
| M. T. At sandy   | d ND \ A                        | J. L. anderson                                    | гt 03                 |

P. H. andewon

| State of Georgia, Wilks   |  |
|---|--|
|   |  |
| THIS INDENTURE, Made this day of Oct  | R. D.  |
| netween 1/1/24 AM / AM                        | 5.1  |
| nd 6 R. F. L. P. A. and Estell Chr  | of the one par   |
| Witnesseth, That the said of A. A. P. D. and                                | Ostale Malde   |
| or aid in consideration of the sum of Secret Il                             |  |
| ash in hand paid, the receipt whereof is hereby acknowledged, hath ba       |  |
| elease and forever quit-claim to the said A. H. Muslers                     |  |
| eirs and assigns, all the right, title, interest, claim or demand, the said | 19 R Pld It and Estelllen                                    |
|   |  |
| he fallawing Lits of land Crear   | led in the amision of the                                    |
| A Millersun Castato Describe  | a as follows for No  |
| Cantaing 193 acres Juiney in South an North by B Millederson                | Lunds of Heure and Su  |
| Cant by I & Resders Id 2 Brends   | I I Wenn en soll our   |
| Cont by J. L. Clarkers on J. Buch   | in 278 Ceres Summe.  |
| En and Estige Billerinan Sunt   | Jan Worth PH aulisan   |
| Mill Hardon leegh Lung in   | il Burkylale Placer our                                      |
| It anderson will the Thureine   | Allace Curling 3500  |
| aning funder of W. Stundard an  | Suith our With wo After                                      |
| Illar en Eart J P Thurten W<br>I Standing and Lats No 6 Cant                | - 150 Per westy  |
| Land June Place James Canel   | Got Min SB Will - and Min                                    |
| Les RION Pauxer in Sout En a  | achers an Mutt WN Pace !!                                    |
| id one Got Kingay as the Waads  | lat Carlainy 45 3/4 acre                                     |
| any dand of B. Wullin un Esa  | extan west Hance lat   |
| Warth Heurs ( & Senttun en Synth Misk)                                      | 1 B Wulter and East a S andle                                |
| ith all the rights, members and appurtenances to said                       | ( Kruperly   |
| in any wise appertaining or belonging                                       |  |
| TO HAVE AND TO HOLD The said Tally  | and  |
| the said of D. Austersan  | hetrs and assigns,   |
| that neither the said to U. A. C. M. Cond. to slell                         | Gullerson  |
|   | y time hereafter, by any way or means, have, claim or demand |
| right, title or interest, in or to the aforesaid.                           |  |
| IN TESTIMONY WHEREOF, The sail of the                                       | and Color Chillers on  |
| shereunto set there hand affixed the scal the day and year                  | above written.   |
| SIGNED, SEALED AND DELIVERED IN PRESENCE OF                                 | (lenders a.  |
| TATALINE NO (RIL  | [L. S.]  |
| ay or simuma sky,   | Mmalron [L. S.]  |
| The state of the second of the  | Underson (L.S  |
| Cestell   | e antirson - 190   |

State of Georgia, Wilkes County.

This indenture made this 30 day of Parch 1926 by and between This ink H. Anderson and his Fannie Lewis Anderson in their capacities as excentrices of the last will and testament of Frs. F. A. Anderson, late of said county deceased, parties of the first part, and hiss Fink H. Anderson, of said State and county party of the second part, witnesseth:--

directions of the will of said Ers. F. H. Enderson, duly proported and of record in the office of the Ordinary of said county, have granted by cained and conveyed and do by these presents grant barsain and convey to said party of the second part, her heirs and wassigns, all that tract or parcel of land situate lying and being in said state and county bounded North by lands of Mich. Heard, and lands of sarah Frances Anderson, East by the Washinston and Landard west by Newford creek, being the cash half of the Felix Thurwood place derived by said Ers. F. H. Anderson to Baid corty of the second part. On the containing one hundred seventy five (175) acres more or less, fully described by a classof the same hereto attached.

to have such to hold said tract or parcel of land togother with all and singular the rights members and apportenances to the same being belonging or in anywise apportaining to the only proper use benefit and behoof of said party of the second part, her heirs and assigns forever in fee single.

in witness of which said carties of the first part have he eunto set their hands and affixed their seals the day and year first nove written.

signed scaled and deliver din the presence of

MMBlackwan JO.

January Industrias.)

Park H. anduson L. B.

Superior Court, said couply on the 2 GEORGIA, Wilkes County I hereby certify that this instrument was filed for record in the clerk's office,

12/18/ 1852 Wilks 605 This induture made This eighteenthe day of December in the year of and Lord Eightenhundred and fift, two between Moses I. M. Low com of the coun Anderson of the same place of the other part without that the said Moses I M Lundon for an in consideration of the sum of the humana and fifty dollars to fin in hand paid at and before the sealing and delivery of these presents the receipt is hereby, conveyed and does by these presents grant bargain dele and convey unto the dair John L. Ander his tries and afringers all that lot of Land dituate lying and being in the villedge of Danburg William Deum on the and and V. J. Barksade on the west and the main Street or raad in the South Containers on half acre with the Grocery store there as To have and to hold the fore described house and lot unto him the said John L Anderson his times and apigns together with all the rights members and appertenences to the said house and lot in any wise belo to his and their own proper was beforget as I de Lender for him self his him executors and with the right tille and popipion John I. Anderson his buis and apigms and will ware and forever defined the right and title thereof again themselves and against the claim of all other persons whotover Intestimony whereof the said Moses collinate hath hereunto set his hand and officed his peal the again year first above writing a Deliveror elle of elif Thomas A True low

C. A. A. 46 ₹7 ٧, •

John L. Andergon can dein 1

Georgia & Know all, Buston, by thereo & present, that Wo Zamin of Willes Co the one from & John & andorson of this have this they entered into an agranish to with the said, wo Zum don largano sell & Coming to the said John & an derson all his internal in the store house land on which it slands Known as The ston have of Bartistah & co in the william of Danhung for our hundred of fifty solding in hand hand the might where is in hearty actinowhops and the cultural of the said Madeine is one fronth of Paid house and land on fourth on which the house stood before the house wer enterged by Boster Sole + Co and and all the land accuping by the addition to said houde; and The said WD Line does warrant a defined his interest in dais hours I land unto The daid John & huderson against hursey I the Chains of all other persons plan A Trus low of. " Die 1858 Inimo IS Smith R Watton

State of Georgia ? Wilker County 3 This induction made & entered noto This fight day of Secunder one thousand eight hundred and right Fren between Helio Finermond of The County or stale agreered of the one part and John L. An alwan of The same Con Actualiseth that for and in consideration.

The sum of Eighty Dollars to the said

Felix Shumond in hand haid the sec John I Andrew , They des doth grant bargain In dell convey's relinquish unto the said Show Andrion to by these present dothe grant bargain sell alien Course and Carfine neuto the sould for L'. An down his hier is assignable that & parcel of Land known as a hast of the Danger the wast containing Eighty acres more or less adjoining Land of this Sarah Gutton vi S. J. Malton & the said Mis I An derson, - To have and to hald the said bargained premises with colland dring alar The Dight Members or referenting ances thereof what volver to the said premises being belonging or in any Naise appetaining with the remainder sents existes to posite thereof, to the fole benefit and behorf of the buil Ino L. successor his heis executors administrators and assigns in fee simple and the said Felix Thurse or a upousaid his heirs secutors or administrators and assigns the barguned land and fuerness into the Aniel John L. Anderson his heirs executors adm

mistralice and assigner against all persons Thurmond or any other other jurion or herous whatsvere, shall and will married defined by birtie of the presents, paid Felis Thurmond hath Juseunte of his rand will existed his sed the day you last above miller. delivered in the Justed Telip Thumand Donal Hollandare Holm & Frees low d. D?

12/5/1857 Gennie her in der leere, made and silvered to This lefthe des of De com her and There e light hundred and fefty benen bettern thelix Therein of the Eventy of Willing and State apour of the one part was I had a down of the serve court, and state afore. a said of the other part wehrefull that The said Felix Thermal for and in consideration at the sum of ana hundred dalley to him in hand poid at and hapon the realing and deling of these presents, The recents whereing is hereby acknowledged, hater graded horge sold, aliend, conveyed and compared and by the frest, data great, Long ain, rele alin, comey and confirm on to the soid Ino Le Anderson, his him and afrigues - all that track on horacle Tap land know as the Store hours as lan? an which it nam stone S. lying and being in the holage of dan heing in sur a loudy and atate, adjung said Ino & Success and Ino & Watter-To have and to hala the said hor gain I framing and Land, with all and single for the righty men in and appendinences thereof intuition to The touch prairie him, believe on in any mine appeartain, renter the remancer, rents iforey and papity the of to the only was Monthit - w I hahaaf of The sonce Tuhe Le coursem his him Executing, administration

and a sugary in her deinghte and this Jain Felix Thermo his him Executions premies tratus, the soice hor, and Anderen his him, Executery, adminstrate and a feigery a guit all Jurson on herry clairs by from or under the during Helix Themase whether, whate and forem warrant with define y mentine of these presents In withing when of the Laid They have and affect the Real the du, and you tost above written defind in forence Felif Thurwands Duncel & Tindure Mm 2 Lude in do lon of Thuslow of to

Cargea Willes (but by & Whereas in Obidiences In a writ of Mieri Jaca issued out of The Harrable Superior Court of Said County at the Said of All, Stathain against When I Souslow of Said Country & Stace Achilendan Wife have did lately Siried The Liquid and Souse and Sot Therin after described as The property of John A Touslow and after being duly and butlich advertised agreeable to Law, did on The 1th day of This hat at maching ton The place of kuthic dales for Said County expose the Jame at kublic but on, when the L, Anderson bring the highest trader The Same was knocked dogen to him at the price of one Wandred and Line Hollars Dow This budenture made and intered with This A' chard lighteen Mundred and tifly him to tween The Said Saac A, che Sendow & Ships of Said County of the one part aid the Said the L. Anderson of Said Country of the Last witnight that The Said Isaac, Ach Lud on Raph Ship of Said County for and in Con - Sideration of the Sum of One Mundred and Six dollars to him in hand paid by the Sain Who I Anderson at and before the Sealing seen delivery of these presents The De ceipt whenof is haveby acknowledged hath grante a hargainea and dola and by These the office of Sliph Shiff authorized him suits The Said Who. I. Anderson his heirs and apiges all That Lot of Land lying and County Known as the Frustow House and Cor Containing our agre more or les atting

delan I, Anderson and lying on the brashington Roaderille all the rights and apportances & Said house and lot in any wise apportaining and belonging ined also all the Estate or the tillo huterest Stathano in Law and Equity or otherwise what Soever of in or to the Same to have and to hold the Lain the west and Lot and princises and every part Thereof unto the Said John Lichenderson his hiers and asigns to the buly proper use and benefit and Whent of this Lain then L, Anderson his heirs and assign did or might have held and injuged the Same had it not been siered land dola under the execution In witness where of the Said Isaao, Acheling-More Slips Show I said County hath hereun No Let his hand Seal they day of Alfanth 1859 arvalton

In thetal whereft in boin the humand hith If himself his him or obegin and against the claimed apapris former but tendite against the claim or chung doll to thus presents worrand out defond the right and till though unto the detrud sheeten one explaimences therewide belonging or in anguer appear Thou or left - No hour and to hald und the dard thand, it when the whole of here of here of here of here of here of the will all and dery put on the with mentions and together will all and dery put on the with the will all and dery put on the will be all and dery put on the will all and dery put on the will be all and dery put on the will be a the and dery put on the will be a the and and the all and the all and a the and the all and Audelong containing threshundred and thirty way William - Suther, Mark L. Hourd and Suller A on the Walund Mutous Crake, Adgaing the Eunds of bying and being in the count and blak exoudand former a culan had or percent of land tilleale hus present doth grand bergain tell and canay ends hath granded bergained lila and countyed and by hunds the would wharf is head acknowled year park at and before the dealing and delivery of these theremond for on in considering of the dum of the dear place of the other part, whereboth that the vaise then Felix Thurmand of he count and diese ofoured onethousand light hundred and dead thus, William That of Georgias his enclineur made the 26 day

hereunto Libscribed his name and officed his Leal The day and Jean above written.
Segmed dealed and Allie Homement (2.5) Gm. Huse M. J. andirson John Hillor, J. P Filise Thurmond John L. Anderson Georgin Wilkes County Clerks Court for Said Cumity Recorder in Dook Nosh Jolio 438. May/ Geo. Dyson OIN

Thendus & appendences than unds degend ingelle north all soungulus the orgh of done thinks by my had and hill minime the dile offered in Darling dies adjoined for the being in Darling and sub dies ucidas all of that back of funciale banget hell Course und The land file bong in the heart with his hold from Homelin in hund frais of the our this in Consulcation of his suits had for John Sighting here of the conditions did by the E981/11/6

belonging from my Self my hairs and his kies and opigates for Ever to Theire or froper is I here for and against the Clarices of all other robation in fee here will del my and affect my Seal Sugned beauty Selever about writer

Atale of Georgia his indenture made This lighteen hun tuck Listy five between John Ho. W. War the Mand and State afore said of the one part and with I Anderson of The Same place of the there wert mitnepoth that The Said I think to the for and in consideration to him in hand paid at Malling. and before The sealing and Ilelevery of These housents the recent wherey is hereby Ecknowleages hath granted bargained sold and convey and convey unto the Said Lother L. Successon his him executery administrators all that parcel of land Situate lying and being in the count oforesaid in and a round the villedge of Danburg bounded as follows beginning et . - of John I Anderson Store leaves forming belonging to Barbidale & Company line interest, Francis Me Lindow land This Joining Vaid M'Lundans land and likewier land formily own by Thos. No Lower and thence John 16. Walter do warrant and defend Said

Land and Hauses There on The houses consisting of a Diveling, Ritchen, Smoke a meat house States and corn house under the Same roof against my dely executors and administrator, and against the Claim of all other persons whatever unto the said John L Anderson his him executors and administrators with The execution of a lot of land belonging to the masonie Lage containing our fauth of on acre resove the Grave yard known as the otathan grave yard and twenty yards all around Said grave your, And I do lekewise reserve to much of the lance as now occupied by the of the A. Truslow Vaclor shop, Said shot of ground upon which Said house is on must be held and occarpied by The person who orons the Said Vailors thop in according with wrother agreement for the Varne cereto foir made by the vaid offen to William in other words this inotions = ment must not conflict with my written obligations Concerning The Said Failer, shop with other persons In withing whereof I the Said wohn 16. Wetter have hereinto set my hand and officed my seal the day and grai about willer -Lignice Deafid and deline 3 John It, Halton LS) in the presence of Ofther Dr Booker

of all this heren nhaloweren sexual his regle un source the chain and spring mus marrow and forced This the higher hilly and hopeforeing the sold Thosen the souls tearloaned promises together Ling for hasely her harry see see hours and adminer in the further did the sail that to it That sum proper and lumber in helicof ferrues of Laired say, any mere, Extengened to his and theirs and oppurhunders he seed there I as prised and opergre together mith are the Arghe munders Thux he the said of the dieses of the his here your house, on put seems the hours fraising of land detected your and having him strend advantable day at the and Earling with the said the deadured his und date by the present frame franches huth granter thingenined to and courses frement the securet manual is hearly a Minountery at one the fire the bealing and determing of their Sum of tiff Solean) to her in home france to A The bling for and in consideration of the other for Bedruffette that the sois thus Sand steel of or some of the four front and Then first deg of de exember lything of the County this indentum. made this ·99/1/c/

che stistem any sources the said has & A. Stribling hatte herewite set her hand and office. And show mitten higher solar miller higher solar miller has been ferred about miller higher solar miller has been for the form of the solar of the solar s 6. A Milling Seal J.M. Muse I The Wallow J.S. 

show in the warming and by notice of The wite of Fleat only believe periore or forward like hoore whe property staining by from or inder other decede This heir Aprellitor interimentialing middle neuryour degrund Exitate wind permise into The shall shiete Abedien extention advision when and adverges the Lasgamed wich in the star duch Marke D. propose and thought and chief of the said delin to the qui hain der de les vanus, and perofice Thereof, la the sily being belonging or in any man appear laining verile the Africa lineary thing within towner to the said facinesses muses with all with secreption the respector mounters and live and to have the said haryain page-I have hundred rosed in oil in the A A Bard. Bade to Smulle estate and gite shedenin which terribe as The Estimation has bearing oth ileason has heered, and wordy well that that the sell alien courty and carfine into the soud yourse and Emperound and by there perceinto dethe grant bergain persons hath franted, haganied dold alined, corayed peaced it and hefore the dealing and delivery of these of by hundred med fire Lolline enth in hand Secaral you have in consideration of The sum Jeth, D. Och denger of the saile of Medicaselle the said a state gire and of the same parts dive is the self of the same of the court indentifica made and lest lested 8981/01/1

Heard hath hereunts set his hand and affixed his seal the day and year last above written. Sugared, scaled and Selected & Mark L. Ward Loub of J. oldang Lit Sucusan S. D.

| SHERIFF'S TAX DEED.                  | (Box 1040-2)   | 46091 MARSHALL & BRUGE CO., RASHYILLE  |
|--------------------------------------|--|--|
|                                      |  |  |
| Georg                                | ia, Wilkes   | County   |
|                                      | parties and the property to the state of the | •  |
| Goo M Wa                             | lton   | , the Sheriff of said County, did, on the  |
| whereas, dev of Mou                  | in 19.30 love a writ of t  | fieri facias, issued by  |
| 4 1                                  |  | of said County, against  |
| Miss Pink Anderso                    | n forschool s  | State and County taxes for the year 1929.  |
|                                      |  | reon, in said County of  |
| Wilkes ,                             | State of Georgia, to-wit:  |  |
| That tract of                        | f land in the 178th.Distr  | rict G.M.Wilkes  |
|                                      |  | acres more or less   |
|                                      |  | h and East by lands of   |
|                                      |  | of Miss Pink Anderson  |
| In Bradley county                    | surveyor of Wilkes Count   | ped in plat made by y, Georgia in  |
|                                      |  |  |
| , 2 0 22 232 ] 2700 20111            | and the second   |  |
| :                                    |  |  |
|                                      |  |  |
| levied upon as the property of       |  |  |
| and after due and legal publication  | n (as required by law) being made in th  | he News-Reporter   |
| , a nev                              | wspaper published in said County of Wi   | ilkes  |
| in which sheriff's sales are publish | ed, of the sale of said tract, parcel and l  | ot of land as above described, to satisfy the  |
| tax fieri facias aforesaid, the said | sheriff proceeded on the 1St   | day of April , 19 30   |
| the same being a day of sale, for    | sale, and S. A. Ware   | at the courthouse door in said county, when  |
| 1) I have the highest                | hidden at and for th   | e sum of (183, 86)   |
| Deing then and there the highest     | Dollars and  | eighty-six by the said property was  |
| then and there knocked off to        | S. A. Ware   | eighty-sixts, the said property was  |
| Now this indenture, made a           | nd entered into this thelst  | day ofAbril, 19_30   |
| between Gpa M Walton                 | , Sheriff, aforesa   | nid, of Wilkes   |
| County, of the one part, and         | S. A. Ware   | , of the   |
| County of Wilkes                     | , and State of   | Georgia  |
| of the other part.                   | One l  | hundred eighty-three<br>adamk zand xan marky xanglat                                 |
| Witnesseth, that for and in          | consideration of the sum of  | costs such to him in hand mid  |
|                                      |  | cents, cash to him in hand paid at and before the                                    |
|                                      |  | owledged, the said   |
| Geo M.Walton                         | , Sheriff aforesaid, has granted, bargai   | ined, and sold, and doth by these presents   |
| grant, bargain and sell unto the se  | aid S. A. Ware   |  |
|                                      |  | signs (so far as the office of sheriff authord the improvements thereon as above de- |
|                                      | the state of the s |  |
| To have and to hold the abov         | re premises unto S. A. WE  | ar e   |
|                                      |  | ırchaser   |
|                                      |  | ssigns, in as full and ample a manner as the   |
|                                      | he said Miss Pink Anderson   |  |
| when the said property was levie     | d upon and sold.   | , Sheriff of   |
|                                      |  | and and affixed his scal, the day and year   |
| first above written.                 |  |  |
|                                      | Dio.   | n Walton (L. S.)   |
| Signed, sepled and delivered in th   | ne presence of:  | Sheriff of said County.  |
| lo 9 Ban                             | Mary   |  |
| Bl-Com                               | eeg 510?   |  |
| - EV 2 11 3. (V/1)                   |  |  |
| 1 7 00 9.0                           |  |  |

¢

## SHERIFF TAX DEEDS

GEO. M. WALTON SHERIFF

 $T_0$ 

Under Fi. Fa. of

T.E.GRANADE T.C.

MISS PINK ANDERSON ,

## CLERK'S OFFICE

COUR

Filed for record day o

10

Clerk.

Recorded in Book ....., page ......

thin day of 19

and the second of the second o

Clerk.

GEORGIA, Wilkes County
I hereby certify that this instrument was
filed for record in the clerk's effice,
separator Court, said county on these

3 o'cleck M., and recorded in
seek No. 15 pages 05 this 4

19 30 c

(Box 1040-2) MARSHALL & BRUCE CO., NABHVILLE

| State of Georgia, vilkes   | County.                 |
|--|-------------------------|
| This Indenture, Made this 20th day of Roy and ar   | in the yea              |
| of our Lord One Thousand Nine Hundred and thirty iour  |                         |
| Ers. S. A. Ware, W. N. Ware, and J. H. Ware  | 1                       |
| of the County of Wilkes of the first part, and Hiss Pink   | E. Anderson             |
| of the County of Hilles of the second part:  |                         |
| Witnesseth, That the said narties of the first rart  |                         |
| for and in consideration of the sum of One toller and other verses le  | considerations          |
| Dollars, cash in hand paid, the receipt of which is hereby acknowledged, haveb   | argained and sold an    |
| do by these presents, remise, release, and forever quit claim to the said  |                         |
| nerty of the second part heirs and assigns, all the right, t   | itle, interest, claim o |
| demand, the said parties of the first part   |                         |
| ha ver may have had in and to all that tract or rarcal of land i   | n sai i state           |
| and county within the 178th Listrict G. J. conveys   |                         |
| I. Walton, sheriff, to s. A. ware, by dead dated   |                         |
| of record in Book A-bt on page 505, clerk's office   |                         |
| Court, fully described by a plot attached to said  |                         |
|  |                         |
|  | 10                      |
| Commission that the contract of the section of the contract of |                         |
|  |                         |
|  |                         |
| ,  |                         |
|  |                         |
|  |                         |
|  |                         |
| containing thirty two (2   | 12.1                    |
| acres, more or less, with all the rights, members and appurtenances to said lot  | of land in anywise a    |
| pertaining or belonging.   |                         |
| To Have and to Hold the said lot of land to the said   |                         |
| nort; at the second posot that neither the said posting of   | tha flyst pard          |
| nor their heirs, nor any other person or p   |                         |
| them shall at any time, by any ways or means, have claim, or dema  |                         |
| the aforesaid lot of land or its appurtenances, or any right there   |                         |
| In Testimony Whereof, the said parties of the liret part   |                         |
|  |                         |
| have hereunto set their hand sand affixed their seal the day and y   |                         |
| Signed, Sealed and Delivered in presence of:   | LVare (SEAL             |
| at the way   | Yare (SEAL              |
| History /  | (SEAL                   |
| UBLO 1 1 1 1 1 1 1 1 1 1 1 1 1 1 1 1 1 1 1   | OIND ICEAT              |
| Pot Amery 1. J.A. M  | are (SEAL               |

| Fee Paid.  |                                       |     |  |
|--|---------------------------------------|-----|--|
|  |                                       |     |  |
| and the second of the second of  | ٠.                                    |     |  |
| OUIT CLAIM DEED  |                                       |     |  |
| FROM   |                                       |     |  |
| Da Ware et al  |                                       |     |  |
|  |                                       | wt. |  |
| то   | ages to                               |     |  |
| miss Pink anderson   |                                       |     |  |
|  |                                       |     |  |
| the state of the s | 4                                     |     |  |
| GEORGIA, Wilkes COUNTY   |                                       | *   |  |
| Clerk's Office, Superior Court.  |                                       |     |  |
| Lett for Record. JAA. day of   |                                       |     |  |
| in Book A60 Folio 543  |                                       |     |  |
| D.ec -1 D. 100 349   |                                       |     | A STATE OF THE PROPERTY OF THE |
| C. J. Phrancerk  | · · · · · · · · · · · · · · · · · · · |     |  |
|  |                                       |     |  |

This indenture made this November 26th.1934 by and between Wilkes County, a political subdivision of the State of Georgia, acting by and through J.W.Callaway, its Chairman of the Board of Commissioners of Roads and Revenues of said County, and through B.I.Cheney, the duly authorized clerk of the same body, as first party, and Pink Anderson of said County and State of the second part,

Witnesseth: That the first party for and in consideration of the sum of One hundred and nimety two Dollars and eightty one cents (\$192.81), cash in hand paid before the sealing and delivery of these presents, receipt being acknowledged, hath bargained, sold and conveyed, and by these presents doth bargain, sell and convey, unto the second party her heirs and assigns,

"That tract of land in the 178th.District G.M.Wilkes County, Georgia containing thirty acres more or less and bounded by lands of Miss Frances Anderson and other lands of Miss Pink Anderson, and located on the Washington-Danburg Road, about one-half mile Southwest of Sandtown or nyde, the seid tract of land being more particularly described by a plat of the same made by J.P.Bradley, County surveyor of Wilkes County, Georgia on April 24th.1928 and hereto referred as a part of the description. The said land is the same tract described in deed made by George M.Walton, sheriff, to Wilkes County, on June 5th.1928. "

TO HAVE AND TO HOLD unto the said party of the second part, her heirs, assigns, executors, administrators, in as full and ample manner as the same was held, possessed or enjoyed by the first party or its predecessors in title, with all and singular the rights, memberse, easements and appurtenances to the same appertaining, being or belonging.

In witness whereof the first party has hereunto set its hand and affixed its seal by its duly authorized officers aforestated.

WILKES COUNTY (L.S.)

By Collection
Cheirmen of Board of Commissioners of Roads and
Signed, seal- Revenues of Wilkes County, Georgia
ed and delivered in presence
of Attest B. Character
Clerk of Board of Commissioners of Roads and
Revenues of Wilkes County, Georgia.

Wilkes County, Georgia.